Tillamook County

DEPARTMENT OF COMMUNITY DEVELOPMENT BUILDING, PLANNING & ON-SITE SANITATION SECTIONS



1510 – B Third Street Tillamook, Oregon 97141 www.tillamook.or.us Building (503) 842-3407 Planning (503) 842-3408 Sanitation (503) 842-3409 FAX (503) 842-1819 Toll Free 1(800) 488-8280

Land of Cheese, Trees and Ocean Breeze

NOTICE OF ADMINISTRATIVE REVIEW FOR PARTITION REQUEST #851-22-000012-PLNG / LA CONTRADA, LLC and ONION PEAK DESIGN AND

TOGETHER WITH PROPERTY LINE ADJUSTMENT REVIEW #851-22-000010-PLNG / LA CONTRADA, LLC and ONION PEAK DESIGN

NOTICE TO MORTGAGEE, LIENHOLDER, VENDOR OR SELLER: ORS 215 REQUIRES THAT IF YOU RECEIVE THIS NOTICE, IT MUST BE PROMPTLY FORWARDED TO THE PURCHASER

Date of Notice: March 25, 2022

Notice is hereby given that the Tillamook County Department of Community Development is considering the following:

#851-22-000012-PLNG: A Partition requests to create two (2) residential properties together with a property line adjustment. Located within the Neah-Kah-Nie Unincorporated Community. The subject properties are accessed via a private easement identified as Via Del Fino, a private road. Subject properties are identified as Tax Lot 507 of Section 20BC, Township 3 North, Range 10 West of the Willamette Meridian, Tillamook County Oregon (Tax Lot 507 was formally a portion of Tax Lot 500 and is now identified as Parcel 3 of Partition Plat 2021-16.) and Tax Lot 504 of Section 20BC, Township 3 North, Range 10 West of the Willamette Meridian, Tillamook County Oregon. The subject properties are zoned Neahkahnie Urban Residential Zone (NK-15). Property owner is La Contrada, LLC. Applicant is Onion Peak Design.

Written comments received by the Department of Community Development **prior to 4:00p.m. on April 8, 2022**, will be considered in rendering a decision. Comments should address the attached criteria upon which the Department must base its decision. Notice of the application, a map of the subject area, and the applicable criteria are being mailed to all property owners within <u>250 feet</u> of the exterior boundaries of the subject property for which an application has been made and other appropriate agencies at least 14 days prior to this Department rendering a decision on the request. The decision will be rendered no sooner than April 11, 2022.

A copy of the application, along with a map of the request area and the applicable criteria for review are available for inspection on the Tillamook County Department of Community Development website: www.co.tillamook.or.us/commdev/landuseapps and is also available for inspection at the Department of Community Development office located at 1510-B Third Street, Tillamook, Oregon 97141.

If you have any questions about this application, please call the Department of Community Development at 503-842-3408 x 3315 or arimoldi@co.tillamook.or.us.

Sincerely,

Angela Rimoldi, Planning Permit Technician



Enc. Applicable Ordinance Criteria Vicinity, Assessor and Zoning Maps

REVIEW CRITERIA

TILLAMOOK COUNTY LAND DEVELOPMENT ORDINANCE

SECTION 3.300: NEAHKAHNIE URBAN RESIDENTIAL ZONES (NK-7.5, NK-15, NK-30)

(4) STANDARDS: Land divisions in the NK-7.5, NK-15 and NK-30 zones shall conform to the following standards, unless more restrictive supplementary regulations apply:

(a) The minimum size for the creation of new lots or parcels shall be 7,500 square feet in the NK-7.5 zone; 15,000 square feet in the NK-15 zone and 30,000 square feet in the NK-30 zone with the following exceptions:

- 1. The provisions of the cluster subdivision section of the Land Division Ordinance or of the PD Overlay zone in the Land Use Ordinance may be used to concentrate development on a portion of a contiguous ownership except that no lots shall be created that are less than 7,500 square feet.
- 2. In the Neahkahnie Special Hazard Area, the minimum lot size shall be determined in accord with the requirements of Section 4.070 of the Land Use Ordinance, but such lots shall not be smaller than the minimums provided in the NK-7.5, NK-15 and NK-30 zones.
- (b) The minimum lot width shall be 60 feet.
- (c) The minimum lot depth shall be 75 feet.

(f) The minimum rear yard shall be 20 feet, except on a street corner lot where it shall be 5 feet

TILLAMOOK COUNTY LAND DIVISION ORDINANCE

SECTION 070: PRELIMINARY PLAT APPROVAL CRITERIA

- (1) Approval Criteria. The Approval Authority (Director for partitions and Planning Commission for subdivisions) may approve, approve with conditions or deny a preliminary plat. The Approval Authority decision shall be based on findings of compliance with all of the following approval criteria:
 - (a) The land division application shall conform to the requirements of this ordinance;
 - (b) All proposed lots, blocks, and proposed land uses shall conform to the applicable provisions of the Land Use Ordinance Article 3 Zone Regulations and the standards in Section 150 of this ordinance;
 - (c) Access to individual lots, and public improvements necessary to serve the development, including but not limited to water, sewer and streets, shall conform to the standards in Sections 150 and 160 of this ordinance;
 - (d) The proposed plat name is not already recorded for another subdivision, does not bear a name similar to or pronounced the same as the name of any other subdivision within the County, unless the land platted is contiguous to and platted by the same party that platted the subdivision bearing that name or unless the party files and records the consent of the party that platted the contiguous subdivision bearing that name;
 - (e) The proposed streets, utilities, and surface water drainage facilities conform to Tillamook County's adopted master plans and applicable engineering standards and, within Unincorporated Community Boundaries, allow for transitions to existing and potential future development on adjacent lands. The preliminary plat shall identify all proposed public improvements and dedications;
 - (f) All proposed private common areas and improvements, if any, are identified on the preliminary plat and maintenance of such areas is assured through appropriate legal instrument;
 - (g) Provisions for access to and maintenance of off-right-of-way drainage, if any;
 - (h) Evidence that any required State and Federal permits, as applicable, have been obtained or can reasonably be obtained prior to development; and

- (i) Evidence that improvements or conditions required by the road authority, Tillamook County, special districts, utilities, and/or other service providers, as applicable to the project, have been or can be met, including but not limited to:
 - (i) Water Department/Utility District Letter which states that the partition or subdivision is either entirely excluded from the district or is included within the district for purposes of receiving services and subjecting the partition or subdivision to the fees and other charges of the district.
 - (ii) Subsurface sewage permit(s) or site evaluation approval(s) from the appropriate agency.

TILLAMOOK COUNTY LAND DIVISION ORDINANCE

SECTION 130: PROPERTY LINE ADJUSTMENT CRITERIA (Applicable criteria are in bold and underlined.)

i. Parcel Creation. No additional parcel or lot is created by the lot line adjustment. (Partition review included..)

ii. Lot standards.

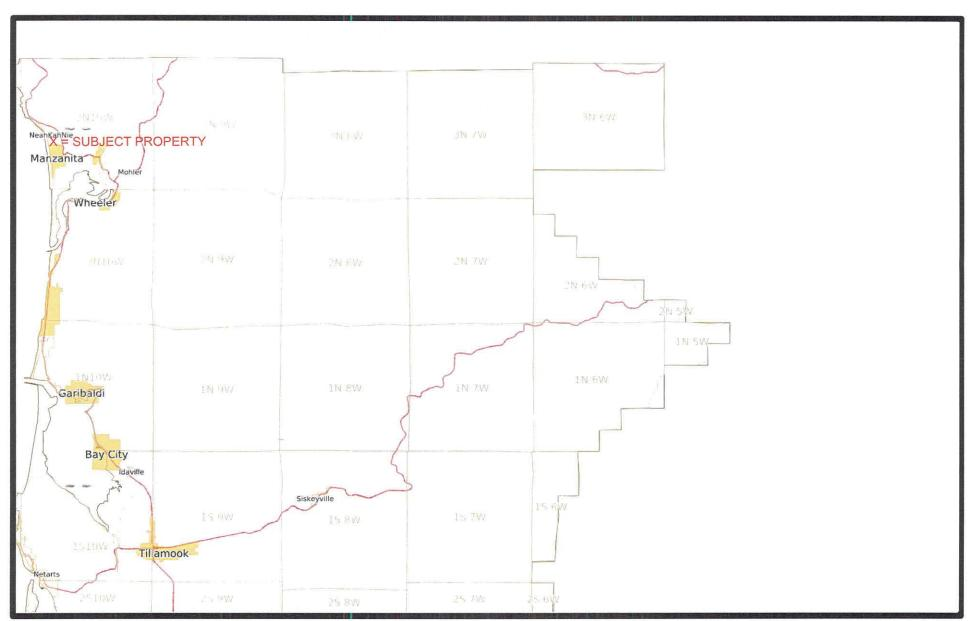
- 1. All lots and parcels conform to the applicable lot standards of the zone including lot area, dimensions, setbacks, and coverage, except where 2. or 3. applies.
- 2. For properties entirely outside an Unincorporated Community Boundary, where one or both of the abutting properties are smaller than the minimum lot or parcel size for the applicable zone before the property line adjustment, one property shall be as large or larger than the minimum lot or parcel size for the applicable zone after the adjustment.
- 3. For properties entirely outside an Unincorporated Community Boundary, both abutting properties are smaller than the minimum lot size for the applicable zone before and after property line adjustment.
- 4. As applicable, all lots and parcels shall conform to the Tillamook County Flood Hazard Overlay Zone.
- iii. Access and Road Authority Standards. All lots and parcels conform to the standards or requirements of Section 150:

 Development Standards for Land Divisions and all applicable road authority requirements are met. If a lot is nonconforming to any road authority standard, it shall not be made less conforming by the property line adjustment.

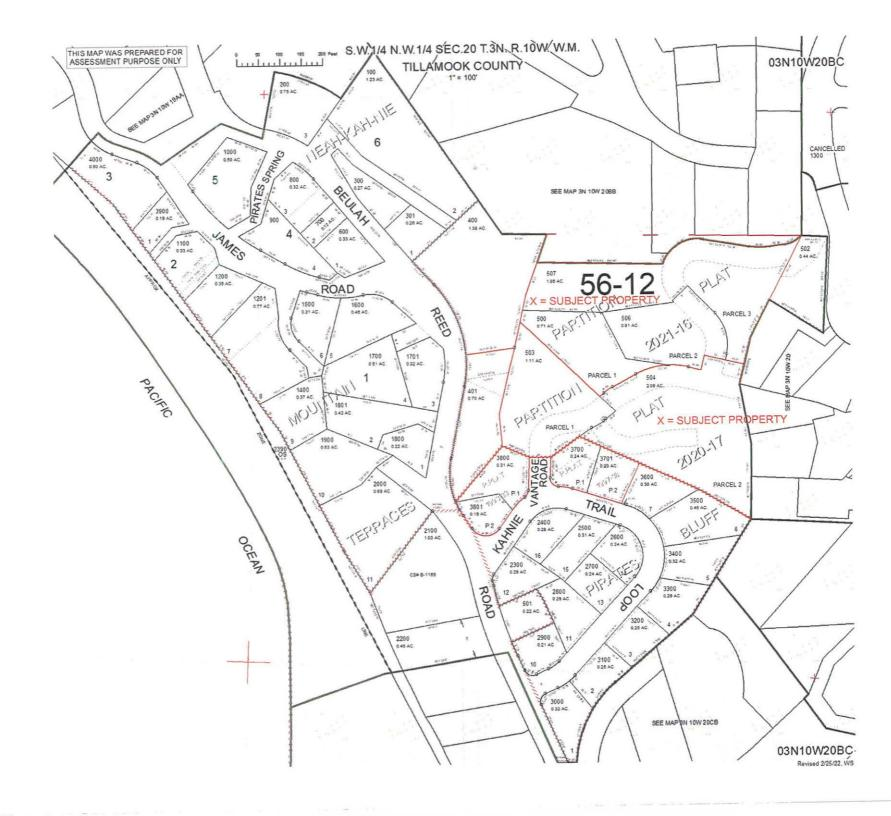
1

Map

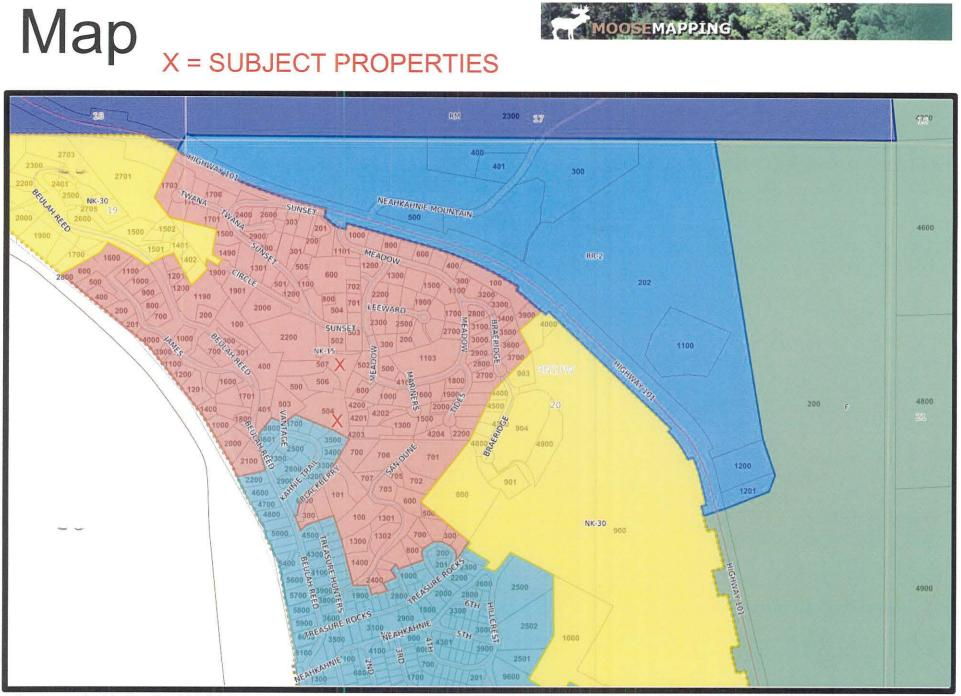




Generated with the GeoMOOSE Printing Utilities







Generated with the GeoMOOSE Printing Utilities

Tillamook County, Oregon 12/30/2020 01:58:20 PM DEED-MPLAT \$25:00 \$11:00 \$61:00 \$10:00 \$5:00 - Total =\$112.00

2020-009422

00208635202000094220040845

TILLAMOOK COUNTY CLERK'S OFFICE

PLAT CABINET B SLIDE/327 - 8

002083552020000942200100
I hereby certify that the within instrument was received for record and recorded in the County of Tillamook, State of Oregon.

Tassi O'Neil, Tillamook County Clerk

SUBDIVISION	NAME	
CONDOMINIUM	NAME	
^	PLAT NUMBER 2020- 11	
APPLICANT'S NAME:		
La Contrada, LLC		ř.
Partition Plat		
PROPERTY OWNER NAME:		
La Contrada, LL	C	
Partitionplato 2	DO- 17	
LEGAL DESCRIPTION:		
section 20	TOWNSHIP: 3N	range: 10
er.		
RETURN ADDRESS: Tillan	100K CO. Surveyor	

1510 3rd St, Ste C Tillamook, OR 97141



Tillamook County Department of Community Development

1510-B Third Street. Tillamook, OR 97141 | Tel: 503-842-3408 Fax: 503-842-1819

OFFICE USE ONLY

Date Stamp

www.co.tillamook.or.us

PROPERTY LINE ADJUSTMENT APPLICATION

Applicant/Repre		Ohama	7 99/04	MA MA	R 2 1 2022
Name: Onion Peak D		Phone: 503-440)-4403		- 1 2027
Address: 11460 Ever	green Way	Chahaiaa	71 07404		U
City: Nehalem		State: OR	Zip: 97131	— Папач	und Donied
Email: erick.opd@gm	ail.com		7074	Appro	
Property Owner (Unit A)			Receipt	
Name: Dan Conner L	LC	Phone:	those phase	Fees:	π.
Address: 6442 N. Ma	aroa Ave	×		Permit N	lo:
City: Fresno		State: CA	Zip: 93704		- COOOLO -PLNG
Email: dan@londonpi	roperties.com				
Property Owner (Unit B)				
Name: La Contrada		Phone:			
Address: 6442 N. N	laroa Ave			Pilate III III III III III III III III III I	
City: Fresno		State: CA	Zip: 93704		
Email: dan@londonp	properties.com				
Property Owner (Unit C)				
Name: La Contrada	LLC	Phone:			
Address:					
City:		State:	Zip:		
Email:					
Describe the purn	ose of the pro	nosed property li	ne adjustment(s)		
Between A and B - R			STATE CONTRACTOR AND		
Between B and C - A					
				(((())))	
Unit A Location:		791-20-00-00-00-0			
Site Address: 8015	Circle Drive Neb	olom OD 07121			
Map Number:	3N	10W		20 BB	2200
Trop Harrison	Township	Range	11	Section	Tax Lot(s)
Zoning: NK-15					
Existing Use of Site	es: Residential	7-02-201			
Unit B Location:	-	100000000000000000000000000000000000000			W
Site Address: N/A					
Map Number:	3N	10W		20 BC	500
	Township	Range		Section	Tax Lot(s)
Zoning: NK-15					
Existing Use of Site	es: Vacant Land				
	1)	
Property Line Ad	djustment Appl	ication	Rev. 9/18/15	1	Page 1

Unit C Location:

Map Number:	3N	10W		20 BC	504
	Township	Range		Section	Tax Lot(s)
Coning: NK-15					
Existing Use of Sites	: Vacant Land				
Taxlot (Unit	te\	Eviet	ting Size	New Siz	
3N 10 20 BB TL 2200	<i>131</i>	3.02 Acres	ung Size	2.63 Acres	e
3N 10 20 BC TL 500);	1.86 Acres		2.29 Acres	
3N 10 20 BC TL 504		2.06 Acres		2.02 Acres	
Preliminary Propert ☐ Identification of a	all existing an		☐ Other inform	mation:	
lot lines and dime Footprints and di structures (include structures)	imensions of	-		7.00	
 Location and dim and streets 	ensions of dr	iveways			
☐ Location of lands Tillamook County					
☐ Existing fences ar		a Overlay			
☐ Sewage Disposal	System				
Authorization					
	tion does no	t accura norn	alt approval T	he continue and/or mane	uto accusa ala II la
				he applicant and/or prope e, and local permits. Withi	Action 1980 - The Control of the Con
				ustment shall be filed and	The second terminal second second second second
				es that the information sub	
ccurate, and consis					milited is complete
) ,				
	1//				2/11/
egally Authorized Signature		\Longrightarrow			3/11/22
		-			Degic
	1/				3/11/20
gally Authorized Signature	/		100		1/6/0C
1//	All				
11/-	14				3/11/22
gally Authorized Signature	10		***		Dete
	5				i

APPROVAL STANDARDS:

- All property sizes, setbacks and other dimensional attributes resulting from a property line adjustment shall conform to the provisions of the Tillamook County Land Use Ordinance and the Tillamook County Land Division Ordinance.
- 2. A property line adjustment shall not result in the creation of a new lot or a replat of an existing subdivision or partition.
- 3. When one or more of the properties is larger than the minimum lot size in the zone, the same number of properties shall be as large or larger than the minimum lot size after the adjustment. When all properties are as large or larger than the minimum property size prior to the adjustment, no adjusted properties shall be reduced below the minimum lot size.

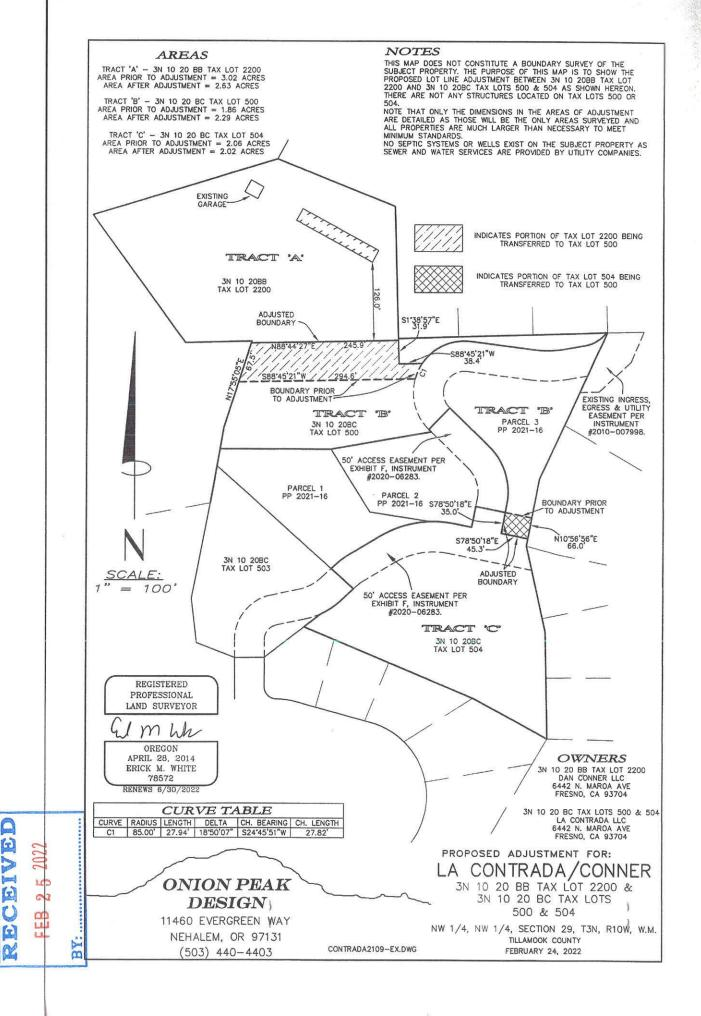
APPROVAL-CRITERIA FOR ADJUSTMENTS IN RESOURCE AND COMMERCIAL ZONES:

In addition to the approval standards listed above, property line adjustments in resource zones (Farm and Forest) must comply-with the following criteria. Please use a separate sheet of paper to explain how the proposed adjustment complies with these criteria. Other information such as air photos (available through the GIS database) that would help to show how the adjustment complies with the criteria may also be submitted.

- In commercial zones, properties to be adjusted shall be shown to be of a size that is at least as appropriate to maintain the existing commercial enterprise and remain in compliance with Section 4.030: Off-Street Parking & Off-Street Loading Requirements of the Tillamook County Land Use Ordinance.
- If the proposed adjustment involves the transfer of a dwelling from one property to another, the property that will acquire the dwelling must either receive land use approval for the dwelling, or a deed affidavit shall be recorded by the owner of the property where the dwelling was originally located, prohibiting the establishment of any new principal dwellings on that property.
- On land zoned for exclusive farm use, forest use or mixed farm and forest use, a property line adjustment may not be used to:
 - a. Decrease the size of a tract that, before the relocation or elimination of the common property line, is smaller than the minimum lot or parcel size for the applicable zone and contains an existing dwelling or is approved for the construction of a dwelling, if the abutting vacant tract would be increased to a size as large as or larger than the minimum tract size required to qualify the vacant tract for a dwelling;
 - b. Decrease the size of a tract that contains an existing dwelling or is approved for construction of a dwelling to a size smaller than the minimum lot or parcel size, if the abutting vacant tract would be increased to a size as large as or larger than the minimum tract size required to qualify the vacant tract for a dwelling; or
 - c. Allow an area of land used to qualify a tract for a dwelling based on an acreage standard to be used to qualify.

THE APPLICATION MUST INCLUDE:

- 1. Completed application form, signed by the applicant and all property owners.
- 2. Application Fee.
- Completed preliminary map/survey.
- Written explanation of how the adjustment complies with the standards for a property line adjustment in a resource zone.
- 5. Copy of most recent deed or contract for each parcel involved.





Tillamook County Department of Community Development 1510-B Third Street. Tillamook, OR 97141 / Tel: 503-842-3408

www.co.tillamook.or.us

Fax: 503-842-1819

OFFICE USE ONLY

Date Stamp

RECEIVED

LAND DIVISION APPLICATION

			JAN 10 aga-
Applicant □ (Check Box if Same as	Property Owner)		JAN 1 0 2022
Name: Onion Peak Design	none: 503-440-4403		BY: 2+ DCD
Address: 11460 Evergreen Way			□Approved □Denied
City: Nehalem St	ate: OR Zip: 9713	1	Received by: 55
Email: erick.opd@gmail.com			Receipt #: 12377
Property Owner			Fees: 409,00
	none: 559-436-4050		Permit No: 851-22-100 2 -PLNG
Address: 6442 N. Maroa Ave			851-12-100 1 -PLNG
City: Fresno St	ate: CA Zip: 93704	1	
Email: dan@londonproperties.com	,		
Location:			
Site Address: N/A			
Map Number: 3N	10W Range	20 BO Section	504 Tax Lot(s)
	Plat (Pages 1-2) General Information Parcel zoning and over the Block Clear identification of "Preliminary Plat" and Name and addresses developer, and engin	☐ Final Plat (Page on erlays f the drawing as d date of preparation of owner(s),	☐ Fifteen (15) legible "to scale" hard copies ☐ One digital copy
 □ Existing streets with names, right-of-way, pavement widths, access points. □ Width, location and purpose of existing easements □ The location and present use of all structures, and indication of any that will remain after platting. □ Location and identity of all utilities on and abutting the site. If water mains and sewers are not on site, show distance to the nearest one and how they will be brought to standards □ Location of all existing subsurface sewerage systems, including drainfields and associated easements 	Existing Condition Ground elevations sh contour lines at 2-foo interval. Such ground shall be related to so benchmark or other capproved by the Court The location and elev closest benchmark(s) adjacent to the site Natural features such ways, rock outcroppin recharge areas, wetlated beaches, dunes and the For any plat that is 5 the Base Flood Elevat Flood Insurance Rate	own by Interventical elevations me established datum inty Surveyor ation of the within or as drainage ings, aquifer inds, marshes, ide flats acres or larger, ion, per FEMA	Other information:
Land Division Permit Application	Rev 9/11/15		Page 1

□ Proposed lots, streets, tracts, open space and park land (if any); location, names, right-of-way dimensions, approximate radius of street curves; and approximate finished street center line grades. All streets and tracts that are being held for private use and all reservations and restrictions relating to private tracts identified □ Location, width and purpose of all proposed deed restrictions, in outline form □ Approximate dimensions, area calculation (in square feet), and identification numbers for all proposed lots and tracts	including hting with including od the for nections m utility ating that
Additional Information Required for Subdivisions Preliminary street layout of undivided portion of lot Special studies of areas which appear to be hazardous due to local geologic conditions Where the plat includes natural features subject to the conditions or requirements contained in the County's Land Use Ordinance, materials shall be provided to demonstrate that those conditions and/or requirements can be met Approximate center line profiles of streets, including extensions for a reasonable distance beyond the limits of the proposed Subdivision, showing the proposed finished grades and the nature and extent of construction Additional Information Required for Subdivisions Profiles of proposed drainage ways In areas subject to flooding, materials shall submitted to demonstrate that the requirer the Flood Hazard Overlay (FHO) zone of the Land Use Ordinance will be met Land Use Ordinance will be met If lot areas are to be graded, a plan showing nature of cuts and fills, and information on character of the soil Proposed method of financing the construct common improvements such as street, drai ways, sewer lines and water supply lines	nents of County's the he

 □ FINAL PLAT (LDO 090(1)) □ Date, scale, north arrow, legend, highways, and railroads contiguous to the plat perimeter □ Description of the plat perimeter □ The names and signatures of all interest holders in the land being platted, and the surveyor □ Monuments of existing surveys identified, related to the plat by distances and bearings, and referenced to a document of record □ Exact location and width of all streets, pedestrian ways, easements, and any other rights-of-way □ Easements shall be denoted by fine dotted lines, and clearly identified as to their purpose □ Provisions for access to and maintenance of off-right-of-way drainage □ Block and lot boundary lines, their bearings and lengths □ Block numbers □ Lot numbers □ The area, to the nearest hundredth of an acre, of each lot which is larger than one acre □ Identification of land parcels to be dedicated for any purpose, public or private, so as to be distinguishable from lots intended for sale 	Certificates: Title interest & consent
Authorization This permit application does not assure permit approve responsible for obtaining any other necessary federal, so review and approval, all final plats for land divisions except as required otherwise for the filing of a plat to lead to the applicant verifies that the information submitted information submitted with this application.	tate, and local permits. Within two (2) years of final shall be filed and recorded with the County Clerk, awfully establish an unlawfully created unit of land.
Property Owner Contrades I.C. Property Owner Contrades I.C.	12/23/2/ 12/23/2/ Nember/managen

Rev. 9/11/15

Land Division Permit Application

NOTES

THIS MAP DOES NOT CONSTITUTE A BOUNDARY SURVEY OF THE SUBJECT PROPERTY. THE PURPOSE OF THIS MAP IS TO SHOW THE PROPOSED PARTITION AS PER THE TILLAMOOK COUNTY PLANNING DEPARTMENT PARTITION PROCEDURES. TAX LOT 504 IS BEING PARTITIONED INTO THREE PARCELS AS SHOWN HEREON. THE EXTERIOR BOUNDARY OF TAX LOT 504 SHOWN HEREON ASSUMES THE COMPLETION OF THE BOUNDARY LINE ADJUSTMENT BEING SUBMITTED CONCURRENTLY WITH AND ASSUMES THE ADJUSTMENTS ARE COMPLETED PRIOR TO FILING OF THIS PARTITION.

NO STRUCTURES CURRENTLY EXIST ON THE SUBJECT PROPERTY.

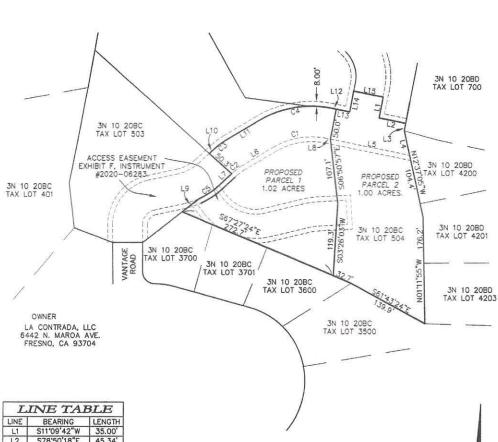
SEWER AND WATER SERVICES ARE PROVIDED BY LOCAL PUBLIC AGENCIES.

REGISTERED PROFESSIONAL LAND SURVEYOR

amul

OREGON APRIL 28, 2014 ERICK M. WHITE 78572

RENEWS 6/30/2022



L1	S11'09'42"W	35.00'
L2	S78'50'18"E	45.34
L3	S10'56'56"W	12.19'
L4	S12'37'05"E	41.32
L5 -	N78*50'18"W	135.08
L6	S59*26'05"W	60.68
L7	S47'34'28"W	35.58
L8	N78'50'18"W	7.03'
L9	N52"5'46"E	35.18'
L10	\$47'34'28"W	29.47
L11	N59'26'05"E	60.68
L12	S78'50'18"E	6.68
L13	S78'50'18"E	23.39
L14	N11'09'42"E	35.00'
115	S78'50'18"F	50.00

		CUF	VE T	ABLE	
CURVE	RADIUS	LENGTH	DELTA	CH. BEARING	CH. LENGTH
C1	125.00	91.03'	41"43"37"	S8017'53"W	89.04
C2	75.00	15.53	11'51'37"	S53'30'17"W	15.50'
C3	125.00	25.88'	11'51'37"	N53'30'17"E	25.83'
C4	175.00	127.45	41"43"37"	N8017'53"E	124.65
C5	125.00	39.44	18'04'48"	N56*36'52"E	39.28'

SCALE: 1" = 100"

PROPOSED PARTITION FOR:

LA CONTRADA, LLC

3N 10 20 BC TAX LOT 504

NW 1/4, SECTION 20, T3N, R10W, W.M. TILLAMOOK COUNTY FEBRUARY 24, 2022

ONION PEAK DESIGN

11460 EVERGREEN WAY NEHALEM, OR 97131 (503) 440-4403

CONTRADA2112-EX.DWG



Nehalem Bay Wastewater Agency SEWER AVAILABILITY


Date:	February 24, 2022		
To:	Tillamook County Building Department (Fax#503-842-1819)		
From:	Nehalem Bay Wastewater Agency		
RE:	Sewer Availability		
	gent of Nehalem Bay Wastewater Agency, I confirm that sewer is to the following lot within our service area boundary:		
	3N 10 20BC TL 504		
Owner of	f Record: LA CONTRADA, LLC/Dan Conner		

This letter shall not create a liability on the part of Nehalem Bay Wastewater Agency, or by an agent, or employee thereof, for the services described above.

Lot Partition

Keri Scott, Executive Assistant Nehalem Bay Wastewater Agency

Project Information:





9155 Nehalem Road a Nehalem Oregon 97131 (503) 368-7309

DATE: March 3, 2022

TO: Tillamook County One-Stop Permit Counter

Tillamook County Department of Community Development 1510 – B Third Street Tillamook, Oregon 97141			
FROM: Neahkahnie Water District			
Re: Water Availability Letter – <u>Dan Conner/ Erick White</u>			
Dear Sir/Madame,			
The property identified in the above-captioned application is included within this District for purposes of receiving water services and is subject to the ordinances of this District:			
Township: 3N Range: 10W Section: 20BC Tax lot(s): 504			
According to our records, the legal owner is: La Contrada (Dan Conner)			
8015 Circle Drive Nehalem, Oregon 97131			
COMMENTS: Street number not yet assigned - pending			

Per District Water Regulations (see current ordinance in force) this letter in and of itself does not guarantee water service connections for any home built on this (these) lots in the future. Each proposed residence shall have an approved building permit from the county. A water service connection will be allowed following submittal of a completed District water service application, payment of fees, and certification of compliance with any and all other District regulations in place at the time water service is requested.

General Manager

Carrie Mock Signature and Title of Authorized Representative

503-368-7309 Phone

C: property owner, and Architect



Tillamook County, Oregon 09/18/2020 12:36:00 PM DEED-DWARR

2020-06283

Recording Requested By and When Recorded Return To:

La Contrada, LLC 8015 Circle Drive Nehalem, OR 97131 \$110.00 \$11.00 \$10.00 \$61.00 - Total =\$192.00 I hereby certify that the within instrument was received for record and recorded in the County of Tillamook, State of Oregon.

Tassi O'Neil, Tillamook County Clerk

(SPACE ABOVE THIS LINE FOR RECORDER'S USE ONLY)

UNTIL A CHANGE IS REQUESTED, ALL TAX STATEMENTS SHOULD BE SENT TO THE FOLLOWING ADDRESS:
La Contrada, LLC
8015 Circle Drive
Nehalem, Oregon, 97131

Map and Tax Lot # 3N10W20BC0500 & 3N10W20BC0503

SPECIAL WARRANTY DEED

DANIEL J. CONNER, Trustee of the DANIEL J. CONNER SURVIVOR'S TRUST, under declaration of Living Trust dated April 11, 1995 ("Grantor"), for no monetary consideration and as a capital contribution thereto, does hereby convey unto LA CONTRADA, LLC, an Oregon limited liability company ("Grantee"), the following described real property and improvements, in the County of Tillamook, State of Oregon, and more particularly described as follows:

See Exhibit A attached hereto and incorporated herein by this reference.

EXCEPTING AND RESERVING unto the Grantor for itself and for the benefit of its wholly owned entity DAN CONNER LLC, an Oregon limited liability company, the following easements on and over the property described in Exhibit A (the "Burdened Property") from and for the benefit of that certain real property located in Tillamook County, Oregon, as more particularly described on Exhibit B, attached hereto and incorporated by reference (the "Benefitted Property"): (1) for the maintenance of views, as described in Exhibit C, attached hereto and incorporated by reference (the "View Easement"); (2) for purposes of storm water and surface drainage as described in Exhibit D, attached hereto and incorporated by reference (the "Drainage Easements"); (3) for purposes of sanitary sewer utilities, water utilities, electrical utilities, telecommunication utilities and other utilities as described in Exhibit E, attached hereto and incorporated by reference (the "Utilities Easements"); (4) for purposes of access, ingress, egress and through travel as described in Exhibit F, attached hereto and incorporated by reference (the "Access Easement"); and (5) for the maintenance of existing native trees and foliage, as described in Exhibit G, attached hereto and incorporated by reference (the "Tree Easement").

THIS GRANT IS MADE EXPRESSLY SUBJECT TO ALL ENCUMBRANCES DONE, MADE OR SUFFERED BY THE GRANTORS, OR ANY PERSON CLAIMING UNDER THE GRANTORS.

Recording Requested By and When Recorded Return To:

La Contrada, LLC 8015 Circle Drive Nehalem, OR 97131

(SPACE ABOVE THIS LINE FOR RECORDER'S USE ONLY)

UNTIL A CHANGE IS REQUESTED, ALL TAX STATEMENTS SHOULD BE SENT TO THE FOLLOWING ADDRESS:
La Contrada, LLC
8015 Circle Drive
Nehalem, Oregon, 97131

Map and Tax Lot # 3N10W20BC0500 & 3N10W20BC0503

SPECIAL WARRANTY DEED

DANIEL J. CONNER, Trustee of the DANIEL J. CONNER SURVIVOR'S TRUST, under declaration of Living Trust dated April 11, 1995 ("Grantor"), for no monetary consideration and as a capital contribution thereto, does hereby convey unto LA CONTRADA, LLC, an Oregon limited liability company ("Grantee"), the following described real property and improvements, in the County of Tillamook, State of Oregon, and more particularly described as follows:

See Exhibit A attached hereto and incorporated herein by this reference.

EXCEPTING AND RESERVING unto the Grantor for itself and for the benefit of its wholly owned entity DAN CONNER LLC, an Oregon limited liability company, the following easements on and over the property described in Exhibit A (the "Burdened Property") from and for the benefit of that certain real property located in Tillamook County, Oregon, as more particularly described on Exhibit B, attached hereto and incorporated by reference (the "Benefitted Property"): (1) for the maintenance of views, as described in Exhibit C, attached hereto and incorporated by reference (the "View Easement"); (2) for purposes of storm water and surface drainage as described in Exhibit D, attached hereto and incorporated by reference (the "Drainage Easements"); (3) for purposes of sanitary sewer utilities, water utilities, electrical utilities, telecommunication utilities and other utilities as described in Exhibit E, attached hereto and incorporated by reference (the "Utilities Easements"); (4) for purposes of access, ingress, egress and through travel as described in Exhibit F, attached hereto and incorporated by reference (the "Access Easement"); and (5) for the maintenance of existing native trees and foliage, as described in Exhibit G, attached hereto and incorporated by reference (the "Tree Easement").

THIS GRANT IS MADE EXPRESSLY SUBJECT TO ALL ENCUMBRANCES DONE, MADE OR SUFFERED BY THE GRANTORS, OR ANY PERSON CLAIMING UNDER THE GRANTORS.

BEFORE SIGNING OR ACCEPTING THIS INSTRUMENT, THE PERSON TRANSFERRING FEE TITLE SHOULD INQUIRE ABOUT THE PERSON'S RIGHTS, IF ANY, UNDER ORS 195.300 (Definitions for ORS 195.300 to 195.336), 195.301 (Legislative findings) AND 195.305 (Compensation for restriction of use of real property due to land use regulation) TO 195.336 (Compensation and Conservation Fund) AND SECTIONS 5 TO 11, CHAPTER 424, OREGON LAWS 2007, SECTIONS 2 TO 9 AND 17, CHAPTER 855, OREGON LAWS 2009, AND SECTIONS 2 TO 7, CHAPTER 8, OREGON LAWS 2010. THIS INSTRUMENT DOES NOT ALLOW USE OF THE PROPERTY DESCRIBED IN THIS INSTRUMENT IN VIOLATION OF APPLICABLE LAND USE LAWS AND REGULATIONS. BEFORE SIGNING OR ACCEPTING THIS INSTRUMENT, THE PERSON ACQUIRING FEE TITLE TO THE PROPERTY SHOULD CHECK WITH THE APPROPRIATE CITY OR COUNTY PLANNING DEPARTMENT TO VERIFY THAT THE UNIT OF LAND BEING TRANSFERRED IS A LAWFULLY ESTABLISHED LOT OR PARCEL, AS DEFINED IN ORS 92.010 (Definitions for ORS 92.010 to 92.192) OR 215.010 (Definitions), TO VERIFY THE APPROVED USES OF THE LOT OR PARCEL, TO DETERMINE ANY LIMITS ON LAWSUITS AGAINST FARMING OR FOREST PRACTICES, AS DEFINED IN ORS 30.930 (Definitions for ORS 30.930 to 30.947), AND TO INQUIRE ABOUT THE RIGHTS OF NEIGHBORING PROPERTY OWNERS, IF ANY, UNDER ORS 195.300 (Definitions for ORS 195.300 to 195.336), 195.301 (Legislative findings) AND 195.305 (Compensation for restriction of use of real property due to land use regulation) TO 195.336 (Compensation and Conservation Fund) AND SECTIONS 5 TO 11, CHAPTER 424, OREGON LAWS 2007, SECTIONS 2 TO 9 AND 17, CHAPTER 855, OREGON LAWS 2009, AND SECTIONS 2 TO 7, CHAPTER 8, OREGON LAWS 2010.

"Grantor"

Dated: frag 1/2 20

DANIEL J. CONNER, Trustee of the DANIEL J. CONNER SURVIVOR'S TRUST, under declaration of Living Trust dated April 11, 1995

GRANTEE ACKNOWLEDGES THE TERMS AND CONDITIONS OF EACH OF THE EASEMENTS AND RESERVED RIGHTS OF GRANTOR CONTAINED IN EXHIBITS C, D, E, F, G, H, AND I, ATTACHED HERETO. GRANTEE AGREES THAT ANY SUBSEQUENT TRANSFER OF THE PROPERTY CONVEYED HEREBY SHALL BE TRANSFERRED SUBJECT TO THE FOREGOING EASEMENTS, AND ANY TRANSFEREES THEREOF SHALL BE BOUND THEREBY, UNLESS RELEASED IN WRITING BY GRANTOR, OR ITS SUCCESSORS IN AND TO THE BENEFITTED PROPERTY.

"Grantee"

Dated: Aug 26, 20

LA CONTRADA, LLC

an Oregon limited liability company

Daniel I. Conner, Manager

CALIFORNIA ALL-PURPOSE ACKNOWLEDGMENT

A notary public or other officer completing this certificate verifies only the identity of the individual who signed the document to which this certificate is attached, and not the truthfulness, accuracy, or validity of that document.

STATE OF alifornia	
COUNTY OF JALMO	SS

On <u>August ZL</u>, 20 Zo, before me, <u>Wistie M. Wiston</u>, Notary Public, personally appeared <u>David J. Corrow</u>, who proved to me on the basis of satisfactory evidence to be the <u>person(s)</u> whose <u>name(s)</u> is/are subscribed to the within instrument and acknowledged to me that <u>he/she/they</u> executed the same in <u>his/her/their</u> authorized <u>capacity(ies)</u>, and that by <u>his/her/their signature(s)</u> on the instrument the <u>person(s)</u>, or the entity upon behalf of which the <u>person(s)</u> acted, executed the instrument.

I certify under PENALTY OF PERJURY under the laws of the State of California that the foregoing paragraph is true and correct.

WITNESS my hand and official seal.

(SEAL)

Signature

CHRISTIE M. LUEVANO
COMM. #2180669
Notary Public - California
Fresno County
My Comm. Expires Jan. 21, 2021

EXHIBIT A

A tract of land located in the Northwest one-quarter of Section 20, Township 3 North, Range I 0 West of the Willamette Meridian, Tillamook County, Oregon, further described as follows.

Adjusted Parcels 1 and 2, Exhibit 'A', Instrument #2018-007274, Tillamook County Deed Records.

Less and Excepting the following portion of said Adjusted Parcel 1:

Beginning at the Northwest corner of said Adjusted Parcel 1, said point being marked by a 3/4" iron pipe;

Thence North 88°44'27" East 244.81 feet to a 1 1/2" iron pipe;

Thence North 88°11 '58" East 346.70 feet;

Thence Southwesterly along the arc of a 56.18 foot radius curve to the right (radius bears North 52°50'07" West) through a central angle of 43°16'22" a distance of 42.43 feet (chord bears South 58°48'04" West 41.43 feet);

Thence South 80°26'15" West 35.28 feet;

Thence Southwesterly along the arc of a 175.00 foot radius curve to the right through a central angle of 16°39'51" a distance of 50.90 feet (chord bears South 88°46'11" West 50.72 feet);

Thence North 82°53'54" West 105.96 feet:

Thence Southwesterly along the arc of an 85.00 foot radius curve to the left through a central angle of 81°45'18" a distance of 121.29 feet (chord bears South 56°13'27" West 111.26 feet);

Thence South 88°45'21" West 294.55 feet;

Thence North 17°55'05" East 70.72 feet to the Point of Beginning.

See Map B-4040, Tillamook County Survey Records (Remainder Parcel) for dimension details.

Containing 6.56 acres.

The purpose of this legal description is not to create a separate tax lot.

EXHIBIT B

(Benefited Property)

PARCEL 1:

A tract of land located in the Northwest one-quarter of Section 20, Township 3 North, Range 10 West of the Willamette Meridian, Tillamook County, Oregon, further described as follows:

Parcel 1, Exhibit 'A', Instrument #2019-01466, Tillamook County Deed Records.

Together with a portion of Adjusted Parcel 1, Exhibit 'A', Instrument #2018-007274, Tillamook County Deed Records, further described as follows:

Beginning at the Northwest of said Adjusted Parcel 1, said point being marked by a 3/4" iron pipe;

Thence North 88°44'27" East 244.81 feet along the North line of said Adjusted Parcel 1 to a 1 1/2" iron pipe;

Thence South 01°38'57" East 41.86 feet to a 5/8" rebar with plastic cap stamped "ONION PEAK DESIGN";

Thence North 88°45'21" West 38.43 feet to a 5/8" rebar with plastic cap stamped "ONION PEAK DESIGN";

Thence Southwesterly along the arc of a 85.00 foot radius curve to the left through a central angle of 18°50'07" a distance of 27.94 feet (chord bears South 24°45'51" West 27.82 feet) to a 5/8" rebar with plastic cap stamped "ONION PEAK DESIGN";

Thence South 88°45'21" West 294.55 feet through a 5/8" rebar with plastic cap stamped "ONION PEAK DESIGN" to the West line of Adjusted Parcel 1;

Thence North 17°55'05" East 70.72 feet along the West line of Adjusted Parcel 1 to the **Point of Beginning.**

See Map B-4040, Tillamook County Survey Records for details.

PARCEL 2:

A tract of land located in the Northwest one-quarter of Section 20, Township 3 North, Range 10 West of the Willamette Meridian, Tillamook County, Oregon, further described as follows:

Parcel 1, Exhibit 'A', Instrument #2019-01466, Tillamook County Deed Records.

Together with a portion of Adjusted Parcel 1, Exhibit 'A', Instrument #2018-007274, Tillamook County Deed Records, further described as follows:

Commencing at the Northwest corner of said Adjusted Parcel 1, said point being marked by a 3/4" iron pipe;

Thence North 88°44'27" East 244.81 feet along the North line of said Adjusted Parcel 1 to a 1 1/2" iron pipe and the **Point of Beginning**;

Thence North 88°11 '58" East 346.70 feet along the North line of said Adjusted Parcel 1 to a 5/8" rebar with plastic cap stamped "ONION PEAK DESIGN";

Thence Southwesterly along the arc of a 56.18 foot radius curve to the right (radius bears North 52°50'07" West) through a central angle of 43°16'22" a distance of 42.43 feet (chord bears South 58°48'04" West 41.43 feet) to a 5/8" rebar with plastic cap stamped "ONION PEAK DESIGN";

Thence South 80°26'15" West 35.28 feet to a 5/8" rebar with plastic cap stamped "ONION PEAK DESIGN";

Thence Southwesterly along the arc of a 175.00 foot radius curve to the right through a central angle of 16°39'51" a distance of 50.90 feet (chord bears South 88°46'11" West 50.72 feet) to a 5/8" rebar with plastic cap stamped "ONION PEAK DESIGN";

Thence North 82°53'54" West 105.96 feet to a 5/8" rebar with plastic cap stamped "ONION PEAK DESIGN";

Thence Southwesterly along the arc of an 85.00 foot radius curve to the left through a central angle of 62°55'11" a distance of 93.34 feet (chord bears South 65°38'30" West 88.72 feet) to a 5/8" rebar with plastic cap stamped "ONION PEAK DESIGN";

Thence North 88°45'21" West 38.43 feet to a 5/8" rebar with plastic cap stamped "ONION PEAK DESIGN";

Thence North 01°38'57" West 41.86 feet to the Point of Beginning.

See Map B-4040, Tillamook County Survey Records for details.

EXHIBIT C

(View Easement)

A perpetual easement for the maintenance of views (the "View Easement") for the benefit of the Benefited Property, and for any part of it to receive light, air, and an unobstructed view over the Burdened Property, to the extent that such light, air, and view will be received and enjoyed by limiting any structure on the Burdened Property, or any part of it, (except as approved in writing by the Grantor or the Grantor's successor in interest in an to the Benefitted Property) from extending above the plane defined by the following three (3) coordinates (the "View Plane"):

Point	Northing	Easting	Elevation
X	5099.20	5810.36	319.42
Y	5212.00	5633.38	296.01
Z	5040.56	5631.68	293.20

and further to the extent that such light, air, and view will be received and enjoyed by limiting any trees or shrubs on the Burdened Property, no trees or shrubs under the View Plane shall extend into the View Plane, except as approved in writing by the Grantor or the Grantor's successor in interest in an to the Benefitted Property. Any obstruction of such view above the View Plane, as applicable, except for temporary obstructions (i.e. scaffolding and the like) during construction of a structure in the Burdened Property, shall be considered an unauthorized interference with such right or easement and shall be removed on demand at the expense of Grantee, and (his or her) heirs, successors, and assigns in the ownership of the Burdened Property or any part of it. The View Easement shall be appurtenant to and shall run with the Benefitted and Burdened Properties, and shall inure to the benefit of and bind the successors and assigns of Grantor and Grantee respectively. All of Grantor's rights under this View Easement shall pass to Grantor's successors and assigns in and to the Benefitted Property, and all references to Grantee in this View Easement shall be deemed to be references successors and assigns in and to the Burdened Property, and all references to Grantee in this View Easement shall be deemed to be references to such successors and assigns in and to the Burdened Property, and all references to Grantee in this View Easement shall be deemed to be references to such successors and assigns in and to the Burdened Property, and all references to Grantee in this View Easement shall be deemed to be references to such successors and assigns in and to the Burdened Property, and all references to Grantee in this View Easement shall be deemed to be references to such successors and assigns.

NOTE:

Horizontal and Vertical Control: The elevations are based upon assumed & local horizontal and vertical datums. Two control points have been set on site for project control.

Control Point #1 -Lower Gate: Set brass tack and washer in concrete in the Northeast corner of the Easterly gate pillar concrete pad.

Control Point #2- Upper Gate: Set brass tack and washer in concrete pad of Southerly gate pillar. Said brass tack and washer is 0.65' West of rock pillar and 0.4' North of South edge of concrete.

Control Point	Northing	Easting	Elevation
#1	5619.39	5620.94	334.14'
#2	5134.18	5013.28	146.71'

EXHIBIT D

(Drainage Easement)

A perpetual easement on and over the Burdened Property for purposes of storm water and surface drainage (1) over, upon, across, in and through the Burdened Property (the "Surface Drainage Easement"), (2) over, upon over, upon, across, in and through that portion of the Burdened Property defined below as the Drainage Pipeline Easement Area, including the right to construct, install, maintain and repair a pipeline (and in the easement area described below as Easement N, a system of retention walls) in such Drainage Pipeline Easement Area (the "Drainage Pipeline Easement") and (3) the right to connect to and use any and all drainage and water retention systems constructed on the Burdened Property (the "Drainage System Use Easement" and together with the Surface Drainage Easement and the Drainage Pipeline Easement, the "Drainage Easement"); all from and for the benefit of the Benefitted Property. Storm water and surface drainage from the Benefitted Property shall be permitted to discharge upon and flow over, upon, through and under the Burdened Property. Grantee shall maintain the Burdened Property so, at all times, it continues to function as intended. Grantee shall be prohibited from altering or placing anything on the Burdened Property, or developing or improving the Burdened Property, which obstructs, impedes, or interferes with the flow of storm water drainage from the Benefitted Property to, over, upon, across, in and through the Burdened Property. Any obstruction of such drainage, except for temporary obstructions (i.e. in support of construction activities on the Burdened Property for which mitigating measures have been put in place), shall be considered an unauthorized interference with such right or easement and shall be removed on demand at the expense of Grantee, and (his or her) heirs, successors, and assigns in the ownership of the Burdened Property or any part of it. The Drainage Easement shall be appurtenant to and shall run with the Benefitted and Burdened Properties, and shall inure to the benefit of and bind the successors and assigns of Grantor and Grantee respectively. All of Grantor's rights under this Drainage Easement shall pass to Grantor's successors and assigns in and to the Benefitted Property, and all references to Grantor in this Drainage Easement shall be deemed to be references to such successors and assigns. All of Grantee's rights and obligations under the Drainage Easement shall pass to Grantee's successors and assigns in and to the Burdened Property, and all references to Grantee in this Drainage Easement shall be deemed to be references to such successors and assigns.

Drainage Pipeline Easement Area means those portions of the Burdened Property described as the following Easements A, B, E through J (inclusive) and L:

Easement A

A 50.00 foot wide utility (and storm sewer) easement over a portion of Parcels 1 and 2, Partition Plat 2015-21 Tillamook County Survey Records (as adjusted on Map B-3838. Tillamook County Survey Records), situated in the Southwest one-quarter of the Northwest one-quarter of Section 20, Township 3 North, Range 10 West of the Willamette Meridian, Tillamook County, Oregon, further described as follows:

Beginning at the Northwest corner of Vantage Road;

Thence North 00°30'48" West 28.93 feet;

Thence Northeasterly along the arc of a 75.00 foot radius curve to the right through a central angle of 78°33'11" a distance of 102.83 feet (chord bears North 38°45'48" East 94.96 feet);

Thence North 78°02'23" East 49.18 feet;

Thence Northeasterly along the arc of a 75.00 foot radius curve to the left through a central angle of 30°27'55" a distance of 39.88 feet (chord bears North 62°48'25" East 39.41 feet);

Thence North 47°34'28" East 35.58 feet:

Thence Northeasterly along the arc of a 125.00 foot radius curve to the right through a central angle of 11°51'37" a distance of 25.88 feet (chord bears North 53°30'17" East 25.83 feet);

Thence North 59°26'05" East 60.68 feet;

Thence Northeasterly along the arc of a 175.00 foot radius curve to the right through a central angle of 41°43'37" a distance of 127.45 feet (chord bears North 80°17'53" East 124.65 feet);

Thence South 78°50'18" East 30.06 feet;

Thence North 11°09'42" East 48.79 feet:

Thence Northwesterly along the arc of a 55.00 foot radius curve to the left through a central angle of 57°10'46" a distance of 54.89 feet (chord bears North 17°25'41" West 52.64 feet);

Thence North 46°01'04" West 91.18 feet:

Thence Northeasterly along the arc of an 85.00 foot radius curve to the right through a central angle of 143°07'10" a distance of 212.32 feet (chord bears North 25°32'31" East 161.27 feet);

Thence South 82°53'54" East 105.96 feet:

Thence Northeasterly along the arc of a 175.00 foot radius curve to the left through a central angle of 16°39' 51" a distance of 50.90 feet (chord bears North 88°46'11" East 50.72 feet);

Thence North 80°26'15" East 35.28 feet:

Thence Northeasterly along the arc of a 56.18 foot radius curve to the left through a central angle of 43°16'22" a distance of 42.43 feet (chord bears North 58°48'04" East 41.43 feet) to the North line of Parcel 1 Partition Plat 2015-21;

Thence North 88°11'58" East 2.05 feet along the North line of said Parcel I to the Northeast corner thereof;

Thence South 24°59'09" West 78.92 feet along the East line of said Parcel 1;

Thence South 80°26'15" West 31.07 feet;

Thence Southwesterly along the arc of a 225.00 foot radius curve to the right through a central angle of 16°39' 51" a distance of 65.44 feet (chord bears South 88°46'11" West 65.21 feet);

Thence North 82°53'54" West 105.96 feet;

Thence Southwesterly along the arc of a 35.00 foot radius curve to the left through a central angle of 143°07'10" a distance of 87.43 feet (chord bears South 25°32'31" West 66.41 feet);

Thence South 46°01 '04" East 91.18 feet;

Thence Southeasterly along the arc of a 105.00 foot radius curve to the right through a central angle of 57°10'46" a distance of 104.79 feet (chord hears South 17°25'41" East 100.49 feet);

Thence South 11°09' 42" West 48.79 feet;

Thence South 78°50'18" East 45.34 feet to the East boundary of Parcel 2, Partition Plat 2015-21;

Thence South 10°56'56" West 12.19 feet along said East boundary;

Thence South 12°37'05" East 41.32 feet along said East boundary;

Thence North 78°50'18" West 142.11 feet:

Thence Southwesterly along the arc of a 125.00 foot radius curve to the left through a central angle of 41°43'37" a distance of 91.03 feet (chord bears South 80°17'53" West 89.04 feet);

Thence South 59°26'05" West 60.68 feet;

Thence Southwesterly along the arc of a 75.00 foot radius curve to the left through a central angle of 11°51'37" a distance of 15.53 feet (chord bears South 53°30'17" West 15.50 feet);

Thence South 47°34'28" West 35.58 feet;

Thence Southwesterly along the arc of a 125.00 foot radius curve to the right through a central angle of 30°27'55" a distance of 66.47 feet (chord bears South 62°48'25" West 65.69 feet);

Thence South 78°02'23" West 49.18 feet:

Thence Southwesterly along the arc of a 25.00 foot radius curve to the left through a central angle of 78°33'11" a distance of 34.28 feet (chord bears South 38°45'48" West 31.65 feet);

Thence South 00°30'48" East 28.93 feet to the Northeast corner of Vantage Road;

Thence South 89°29' 12" West 50.00 feet along the North line of Vantage Road to the Point of Beginning.

Together with

An 8.00 foot wide utility (and storm sewer) easement adjacent and parallel to the side lines of the above described easement.

The sidelines of said 8.00 foot wide utility easements to extend to or truncate at the exterior boundary of the subject properties (Parcels 1 & 2, Partition Plat 2015-21 Tillamook County Survey Records (as adjusted on Map B-3838. Tillamook County Survey Records)).

The above legal descriptions are intended to coincide with the future road right-of-ways once platted. It is assumed that the utility easements, if different from the platted right-of-way, will adjust to match the final plat.

The purpose of this legal description is to describe and easement, not create a separate tax lot.

Easement B

A 40.00 foot wide utility (and storm sewer) easement over a portion of Parcel 2, Partition Plat 2015-21 Tillamook County Survey Records (as adjusted on Map B-3838. Tillamook County Survey Records), situated in the Southwest one-quarter of the Northwest one-quarter of Section 20, Township 3 North, Range 10 West of the Willamette Meridian, Tillamook County, Oregon, further described as follows:

Beginning at a point that is 69.38 feet North and 135.35 feet East of the Northwest corner of Vantage Road;

Thence South 38°44'12" East 26.32 feet;

Thence Southeasterly along the arc of a 110.00 foot radius curve to the left through a central angle of 18°39'32" a distance of 35.82 feet (chord bears South 48°03'59" East 35.66 feet);

Thence South 67°27'24" West 38.43 feet;

Thence Northeasterly along the arc of a 110.00 foot radius non-tangent curve to the left (radius bears North 12°28'57" East) through a central angle of 8°26'48" a distance of 50.28 feet (chord bears North 89°23'20" East 49.84 feet);

Thence North 76°17'44" East 65.16 feet;

Thence Northeasterly along the arc of an 85.00 foot radius curve to the right through a central angle of 10°14'54" a distance of 14.31 feet (chord bears North 81 °25'11" East 14.29 feet);

Thence North 86°32'38" East 50.04 feet:

Thence North 03°27'22" West 40.00 feet:

Thence South 86°32'38" West 50.04 feet:

Thence Southwesterly along the arc of a 125.00 foot radius curve to the left through a central angle of 10°14'54" a distance of 21.46 feet (chord bears South 81°25'11" West 21.44 feet);

Thence South 76°17'44" West 65.16 feet;

Thence Northwesterly along the arc of a 70.00 foot radius curve to the right through a central angle of 64°58'04" a distance of 79.37 feet (chord bears North 71°13'14" West 75.19 feet);

Thence North 38°44'12" West 19.98 feet;

Thence Southwesterly along the arc of a 125.00 foot radius non-tangent curve to the right (radius bears North 39°03'10" West) through a central angle of 18°38'45" a distance of 40.67 feet (chord bears South 60°16'12" West 40.50 feet) to the **Point of Beginning**.

Together with

An 8.00 foot wide utility (and storm sewer) easement adjacent and parallel to the side lines and end line of the above described easement. The sidelines of said 8.00 foot wide utility easements to truncate at the exterior boundary of the subject property.

The side lines of said easements are to truncate at or extend to the exterior boundary of the subject property (Parcel 2, Partition Plat 2015-21 Tillamook County Survey Records (as adjusted on Map B-3838. Tillamook County Survey Records).

The above legal descriptions are intended to coincide with the future road right-of-ways once platted. It is assumed that the utility easements, if different from the platted right-of-way, will adjust to match the final plat.

The purpose of this legal description is to describe and easement, not create a separate tax lot.

Easement E

A 15.00 foot wide storm sewer easement over a portion of Parcel I, Partition Plat 2015-21 Tillamook County Survey Records (as adjusted on Map B-3838. Tillamook County Survey Records), situated in the Southwest one-quarter of the Northwest one-quarter of Section 20, Township 3 North, Range 10 West of the Willamette Meridian, Tillamook County, Oregon, further described as follows:

Beginning at a point that is 225.71 feet North and 330.99 feet East of the Northwest corner of Vantage Road;

Thence North 34°12'09" East 104.81 feet;

Thence Southeasterly along the arc of a 55.00 foot radius non-tangent curve to the right (radius bears South 47°18'12" West) through a central angle of 16°51 '32" a distance of 16.18 feet {chord bears South 34°16'02" East 16.13 feet);

Thence South 34°12'09" West 89.80 feet:

Thence Northwesterly along the arc of a 175.00 foot radius non-tangent curve to the left (radius bears South 05°41'46" West) through a central angle of 5°44'41" a distance of 17.55 feet (chord bears North 87°00'34" West 17.54 feet) to the **Point of Beginning**.

The purpose of this legal description is to describe and easement, not create a separate tax lot.

Easement F

A 10.00 foot wide storm sewer easement over a portion of Parcel 2, Partition Plat 2015-21 Tillamook County Survey Records (as adjusted on Map B-3838. Tillamook County Survey Records), situated in the Southwest one-quarter of the Northwest one-quarter of Section 20, Township 3 North, Range 10 West of the Willamette Meridian, Tillamook County, Oregon, further described as follows:

Beginning at a point that is 147.51 feet North and 160.23 feet East of the Northwest corner of Vantage Road;

Thence South 47°34'28" West 10.06 feet;

Thence North 48°25'59" West 104.25 feet:

Thence North 41°34'01" East 10.00 feet;

Thence South 48°25'59" East 105.30 feet to the Point of Beginning.

The purpose of this legal description is to describe and easement, not create a separate tax lot.

Easement G

A 15.00 foot wide storm sewer easement over a portion of Parcel 2, Partition Plat 2015-21 Tillamook County Survey Records (as adjusted on Map B-3838. Tillamook County Survey Records), situated in the Southwest one-quarter of the Northwest one-quarter of Section 20, Township 3 North, Range 10 West of the Willamette Meridian, Tillamook County, Oregon, further described as follows:

Beginning at a point that is 174.62 feet North and 314.14 feet East of the Northwest corner of Vantage Road;

Thence South 42°26'33" West 161.29 feet;

Thence Northwesterly along the arc of a 70.00 foot radius non-tangent curve to the right (radius bears North 27°30'22" East) through a central angle of 12°26'44" a distance of 15.21 feet (chord bears North 56°16'17" West 15.18 feet);

Thence North 42°26'33" East 141.17 feet;

Thence Northeasterly along the arc of a 125.00 foot radius non-tangent curve to the right (radius bears South 19°58'10" East) through a central angle of 12°23'21" a distance of 27.03 feet (chord bears North 76°13'31" East 26.98 feet) to the **Point of Beginning**.

The purpose of this legal description is to describe and easement, not create a separate tax lot.

Easement H

A storm sewer easement over a portion of Parcel 2, Partition Plat 2015-21 Tillamook County Survey Records (as adjusted on Map B-3838. Tillamook County Survey Records), situated in the Southwest one-quarter of the Northwest one-quarter of Section 20, Township 3 North, Range 10 West of the Willamette Meridian, Tillamook County, Oregon, further described as follows:

Beginning at the Northwest corner of Vantage Road;

Thence North 69°02'47" West 29.79 feet:

Thence North 00°30'48" West 18.03 feet;

Thence North 89°29'12" East 27.72 feet;

Thence South 00°30'48" East 28.93 feet to the Point of Beginning.

The purpose of this legal description is to describe and easement, not create a separate tax lot.

Easement I

A 10.00 foot wide storm sewer easement over a portion of Parcel 2, Partition Plat 2015-21 Tillamook County Survey Records (as adjusted on Map B-3838. Tillamook County Survey Records), situated in the Southwest one-quarter of the Northwest one-quarter of Section 20, Township 3 North, Range 10 West of the Willamette Meridian, Tillamook County, Oregon, further described as follows:

Beginning at a point that is 16.80 feet North and 288.23 feet East of the Northwest corner of Vantage Road;

Thence South 64°02'39" East 79.77 feet;

Thence South 25°57'21" West 10.00 feet;

Thence North 64°02'39" West 91.83 feet;

Thence North 76°17'44" East 15.67 feet to the Point of Beginning.

The purpose of this legal description is to describe and easement, not create a separate tax lot.

Easement J

A 10.00 foot wide storm sewer easement over the existing drainage situated on Parcel 1, Partition Plat 2015-21 Tillamook County Survey Records (as adjusted on Map B-3838. Tillamook County Survey Records), situated in the Southwest one-quarter of the Northwest one-quarter of Section 20, Township 3 North, Range 10 West of the Willamette Meridian, Tillamook County, Oregon, further described as follows:

Beginning at a point that is 462.12 feet North and 479.85 feet East of the Northwest corner of Vantage Road;

Thence South 19°00'16" West 15.00 feet;

Thence North 70°59'54" West 10.00 feet;

Thence North 19°00'06" East 12.89 feet;

Thence South 82°53'54" East 10.22 feet to the Point of Beginning.

The purpose of this legal description is to describe and easement, not create a separate tax lot.

Easement L

A 10.00 foot wide storm sewer easement over a portion of Parcel 1, Partition Plat 2015-21 Tillamook County Survey Records (as adjusted on Map B-3838. Tillamook County Survey Records), situated in the Southwest one-quarter of the Northwest one-quarter of Section 20, Township 3 North, Range 10 West of the Willamette Meridian, Tillamook County, Oregon, further described as follows:

Beginning at a point that is 378.56 feet North and 133.23 feet East of the Northwest corner of Vantage Road;

Thence South 85°03'36" East 10.00 feet;

Thence South 04°56'24" West 34.96 feet:

Thence South 66°13'32" West 113.57 feet;

Thence South 15°10'44" West 33.09 feet to the Southwest boundary of said Parcel 1;

Thence North 48°25'59" West 11.16 feet along the Southwest boundary of said Parcel 1;

Thence North 15°10'44" East 32.91 feet;

Thence North 66°13'32" East 112.43 feet;

Thence North 04°56'24" East 29.04 feet to the Point of Beginning.

The purpose of this legal description is to describe and easement, not create a separate tax lot.

Easement N

A 15.00 foot wide storm sewer and retention wall easement over a portion of Parcel 1, Partition Plat 2015-21 Tillamook County Survey Records (as adjusted on Map B-3838. Tillamook County Survey Records), situated in the Southwest one-quarter of the Northwest one-quarter of Section 20, Township 3 North, Range 10 West of the Willamette Meridian, Tillamook County, Oregon, further described as follows:

Beginning at a point that is 147.51 feet North and 160.23 feet East of the Northwest corner of Vantage Road;

Thence North 48°25'59" West 255.30 feet;

Thence North 10°04'27" West 17.59 feet:

Thence South 48°25'59" East 266.13 feet;

Thence Southwesterly along the arc of a 125.00 foot radius non-tangent curve to the left through a central angle of 01°42'10" a distance of 3.72 feet (chord bears South 48°25'33" West 3.72 feet);

Thence South 47°34'28" West 11.37 feet to the Point of Beginning.

The purpose of this legal description is to describe and easement, not create a separate tax lot

EXHIBIT E

(Utilities Easement)

A perpetual easement (the "Utilities Easement") on and over the Burdened Property, for purposes of storm drainage utilities, sanitary sewer utilities, water utilities, electrical utilities, telecommunication utilities (the "Utilities") from and for the benefit of the Benefitted Property, (i) to construct, install, use, operate, control, transport through, manage, maintain, modify, repair, relocate and replace the Utilities and any and all associated equipment incident for the operation thereof on, over, upon, across, in and through those portions of the Burdened Property necessary to connect to a public Utility main service line, or any Utility infrastructure constructed on the Burdened Property for the general use of the Burdened Property, including without limitation the specific easement areas described below (collectively, the "Utility Easement Area"), (ii) to connect to and for the use of, any Utility infrastructure constructed on the Burdened Property for the general use of the Burdened Property; and (iii) in, over, upon, across, in and through the Burdened Property for purposes of access, ingress and egress to the Utilities. The Grantee shall not construct or maintain any structures over the Utilities upon construction thereof, expect for pavement, but otherwise may use the Utility Easement Area for any purpose that does not interfere with the Grantor's rights hereunder. All expenses of the construction, installation, use, operation, control, management, maintenance, modification, upgrade, repair or replacement of the Utilities shall be the responsibility of Grantor if the use of such Utilities is exclusive to Grantor, or to the extent the use of the Utilities is shared with Grantee, shall be shared pro rata based on use. Notwithstanding the foregoing, should the Utilities be damaged by the acts or omissions of Grantee or any of its agents, servants, employees or invitees or through the negligence of Grantee of any of its agents, servants, employees or invitees, Grantee shall bear all costs and expenses of repairing the damage and restoring the damaged property to its condition immediately before such damage. The Utilities Easement shall be appurtenant to and shall run with the Benefitted and Burdened Properties, and shall inure to the benefit of and bind the successors and assigns of Grantor and Grantee respectively. All of Grantor's rights under this Utilities Easement shall pass to Grantor's successors and assigns in and to the Benefitted Property, and all references to Grantor in this Utilities Easement shall be deemed to be references to such successors and assigns. All of Grantee's rights and obligations under the Utilities Easement shall pass to Grantee's successors and assigns in and to the Burdened Property, and all references to Grantee in this Utilities Easement shall be deemed to be references to such successors and assigns.

The Utility Easement Area includes the following specific utility easement parcels:

Easement A

A 50.00 foot wide utility easement over a portion of Parcels 1 and 2, Partition Plat 2015-21 Tillamook County Survey Records (as adjusted on Map B-3838. Tillamook County Survey Records), situated in the Southwest one-quarter of the Northwest one-quarter of Section 20, Township 3 North, Range 10 West of the Willamette Meridian, Tillamook County, Oregon, further described as follows:

Beginning at the Northwest corner of Vantage Road;

Thence North 00°30'48" West 28.93 feet;

Thence Northeasterly along the arc of a 75.00 foot radius curve to the right through a central angle of 78°33'11" a distance of 102.83 feet (chord bears North 38°45'48" East 94.96 feet);

Thence North 78°02'23" East 49.18 feet;

Thence Northeasterly along the arc of a 75.00 foot radius curve to the left through a central angle of 30°27'55" a distance of 39.88 feet (chord bears North 62°48'25" East 39.41 feet);

Thence North 47°34'28" East 35.58 feet:

Thence Northeasterly along the arc of a 125.00 foot radius curve to the right through a central angle of 11°51'37" a distance of 25.88 feet (chord bears North 53°30'17" East 25.83 feet);

Thence North 59°26'05" East 60.68 feet;

Thence Northeasterly along the arc of a 175.00 foot radius curve to the right through a central angle of 41°43'37" a distance of 127.45 feet (chord bears North 80°17'53" East 124.65 feet);

Thence South 78°50'18" East 30.06 feet;

Thence North 11°09'42" East 48.79 feet;

Thence Northwesterly along the arc of a 55.00 foot radius curve to the left through a central angle of 57°10'46" a distance of 54.89 feet (chord bears North 17°25'41" West 52.64 feet);

Thence North 46°01'04" West 91.18 feet;

Thence Northeasterly along the arc of an 85.00 foot radius curve to the right through a central angle of 143°07'10" a distance of 212.32 feet (chord bears North 25°32'31" East 161.27 feet);

Thence South 82°53'54" East 105.96 feet:

Thence Northeasterly along the arc of a 175.00 foot radius curve to the left through a central angle of 16°39' 51" a distance of 50.90 feet (chord bears North 88°46'11" East 50.72 feet);

Thence North 80°26'15" East 35.28 feet;

Thence Northeasterly along the arc of a 56.18 foot radius curve to the left through a central angle of 43°16'22" a distance of 42.43 feet (chord bears North 58°48'04" East 41.43 feet) to the North line of Parcel 1 Partition Plat 2015-21;

Thence North 88°11'58" East 2.05 feet along the North line of said Parcel 1 to the Northeast corner thereof;

Thence South 24°59'09" West 78.92 feet along the East line of said Parcel 1;

Thence South 80°26'15" West 31.07 feet:

Thence Southwesterly along the arc of a 225.00 foot radius curve to the right through a central angle of 16°39' 51" a distance of 65.44 feet (chord bears South 88°46'11" West 65.21 feet);

Thence North 82°53'54" West 105.96 feet;

Thence Southwesterly along the arc of a 35.00 foot radius curve to the left through a central angle of 143°07'10" a distance of 87.43 feet (chord bears South 25°32'31" West 66.41 feet);

Thence South 46°01 '04" East 91.18 feet;

Thence Southeasterly along the arc of a 105.00 foot radius curve to the right through a central angle of 57°10'46" a distance of 104.79 feet (chord hears South 17°25'41" East 100.49 feet);

Thence South 11°09' 42" West 48.79 feet:

Thence South 78°50'18" East 45.34 feet to the East boundary of Parcel 2, Partition Plat 2015-21;

Thence South 10°56'56" West 12.19 feet along said East boundary;

Thence South 12°37'05" East 41.32 feet along said East boundary;

Thence North 78°50'18" West 142.11 feet;

Thence Southwesterly along the arc of a 125.00 foot radius curve to the left through a central angle of 41°43'37" a distance of 91.03 feet (chord bears South 80°17'53" West 89.04 feet);

Thence South 59°26'05" West 60.68 feet;

Thence Southwesterly along the arc of a 75.00 foot radius curve to the left through a central angle of 11°51'37" a distance of 15.53 feet (chord bears South 53°30'17" West 15.50 feet);

Thence South 47°34'28" West 35.58 feet;

Thence Southwesterly along the arc of a 125.00 foot radius curve to the right through a central angle of 30°27'55" a distance of 66.47 feet (chord bears South 62°48'25" West 65.69 feet);

Thence South 78°02'23" West 49.18 feet;

Thence Southwesterly along the arc of a 25.00 foot radius curve to the left through a central angle of 78°33'11" a distance of 34.28 feet (chord bears South 38°45'48" West 31.65 feet);

Thence South 00°30'48" East 28.93 feet to the Northeast corner of Vantage Road;

Thence South 89°29' 12" West 50.00 feet along the North line of Vantage Road to the Point of Beginning.

Together with

An 8.00 foot wide utility easement adjacent and parallel to the side lines of the above described easement.

The sidelines of said 8.00 foot wide utility easements to extend to or truncate at the exterior boundary of the subject properties (Parcels 1 & 2, Partition Plat 2015-21 Tillamook County Survey Records (as adjusted on Map B-3838. Tillamook County Survey Records)).

The above legal descriptions are intended to coincide with the future road right-of-ways once platted. It is assumed that the utility easements, if different from the platted right-of-way, will adjust to match the final plat.

The purpose of this legal description is to describe and easement, not create a separate tax lot.

Easement B

A 40.00 foot wide utility easement over a portion of Parcel 2, Partition Plat 2015-21 Tillamook County Survey Records (as adjusted on Map B-3838. Tillamook County Survey Records), situated in the Southwest one-quarter of the Northwest one-quarter of Section 20, Township 3 North, Range 10 West of the Willamette Meridian, Tillamook County, Oregon, further described as follows:

Beginning at a point that is 69.38 feet North and 135.35 feet East of the Northwest corner of Vantage Road;

Thence South 38°44'12" East 26.32 feet;

Thence Southeasterly along the arc of a 110.00 foot radius curve to the left through a central angle of 18°39'32" a distance of 35.82 feet (chord bears South 48°03'59" East 35.66 feet);

Thence South 67°27'24" West 38.43 feet;

Thence Northeasterly along the arc of a 110.00 foot radius non-tangent curve to the left (radius bears North 12°28'57" East) through a central angle of 8°26'48" a distance of 50.28 feet (chord bears North 89°23'20" East 49.84 feet);

Thence North 76°17'44" East 65.16 feet;

Thence Northeasterly along the arc of an 85.00 foot radius curve to the right through a central angle of 10°14'54" a distance of 14.31 feet (chord bears North 81 °25'11" East 14.29 feet);

Thence North 86°32'38" East 50.04 feet;

Thence North 03°27'22" West 40.00 feet;

Thence South 86°32'38" West 50.04 feet;

Thence Southwesterly along the arc of a 125.00 foot radius curve to the left through a central angle of 10°14'54" a distance of 21.46 feet (chord bears South 81°25'11" West 21.44 feet);

Thence South 76°17'44" West 65.16 feet;

Thence Northwesterly along the arc of a 70.00 foot radius curve to the right through a central angle of 64°58'04" a distance of 79.37 feet (chord bears North 71°13'14" West 75.19 feet);

Thence North 38°44'12" West 19.98 feet;

Thence Southwesterly along the arc of a 125.00 foot radius non-tangent curve to the right (radius bears North 39°03'10" West) through a central angle of 18°38'45" a distance of 40.67 feet (chord bears South 60°16'12" West 40.50 feet) to the Point of Beginning.

Together with

An 8.00 foot wide utility easement adjacent and parallel to the side lines and end line of the above described easement. The sidelines of said 8.00 foot wide utility easements to truncate at the exterior boundary of the subject property.

The side lines of said easements are to truncate at or extend to the exterior boundary of the subject property (Parcel 2, Partition Plat 2015-21 Tillamook County Survey Records (as adjusted on Map B-3838. Tillamook County Survey Records).

The above legal descriptions are intended to coincide with the future road right-of-ways once platted. It is assumed that the utility easements, if different from the platted right-of-way, will adjust to match the final plat.

The purpose of this legal description is to describe and easement, not create a separate tax lot..

Easement C

A 15.00 foot wide sanitary sewer easement over a portion of Parcel 1, Partition Plat 2015-21 Tillamook County Survey Records (as adjusted on Map B-3838. Tillamook County Survey Records), situated in the Southwest one-quarter of the Northwest one-quarter of Section 20, Township 3 North, Range 10 West of the Willamette Meridian, Tillamook County, Oregon, further described as follows:

Beginning at a point that is 222.41 feet North and 296.76 feet East of the Northwest corner of Vantage Road;

Thence North 36°28'21" East 130.65 feet;

Thence South 46°01'04" East 15.13 feet:

Thence South 36°28'21" West 114.08 feet:

Thence Southwesterly along the arc of a 175.00 foot radius non-tangent curve to the left (radius bears South 04°18'17" East) through a central angle of 6°51'18" a distance of 20.94 feet (chord bears South 82°16'04" East 20.93 feet); to the **Point of Beginning**.

The purpose of this legal description is to describe and easement, not create a separate tax lot.

Easement D

A 10.00 foot wide water line easement over a portion of Parcel 2, Partition Plat 2015-21 Tillamook County Survey Records (as adjusted on Map B-3838. Tillamook County Survey Records), situated in the Southwest one-quarter of the Northwest one-quarter of Section 20, Township 3 North, Range 10 West of the Willamette Meridian, Tillamook County, Oregon, further described as follows:

Beginning at a point that is 145.84 feet North and 494.24 feet East of the Northwest corner of Vantage Road;

Thence South 12°37'05" East 92.00 feet along the East line of said Parcel 2;

Thence South 77°22'55" West 10.00 feet;

Thence North 12°37'05" West 96.41 feet;

Thence South 78°50'18" East 10.93 feet to the Point of Beginning.

The purpose of this legal description is to describe and easement, not create a separate tax lot.

Easement K

A 10' wide sanitary sewer service easement over adjusted Parcel I, Partition Plat 2015-21 (Map B-3838), Tillamook County Survey Records, located in the Northwest one-quarter of Section 20, Township 3 North, Range 10 West of the Willamette Meridian, Tillamook County, Oregon, further described as follows:

1

Beginning at a point that is 445.32 feet North and 296.32 feet East of the Northwest corner of Vantage Road;

Thence North 57°14'57" West 29.08 feet;

Thence North 88°45'21" East 17.89 feet:

Thence South 57°14'57" East 9.62 feet;

Thence Southwesterly along the arc of an 85.00 foot radius non-tangent curve to the left (radius bears South 78°24'08" East) through a central angle of 07°52'49" a distance of 11.03 feet (chord bears South 7°52'49" West 11.02 feet); to the **Point of Beginning**.

The purpose of this legal description is to describe an easement and is not to create a separate tax lot.

Easement M

A 5.00 foot wide sanitary sewer service easement over a portion of adjusted Parcels 1 and 2, Partition Plat 2015-21 (Map B-3838) Tillamook County Survey Records, located in the Northwest one-quarter of Section 20, Township 3 North, Range 10 West of the Willamette Meridian, Tillamook County, Oregon, further described as follows:

Beginning at a point that is 199.10 feet North and 482.63 feet East of the Northwest corner of Vantage Road;

Thence North 10°56'56" East 101.57 feet;

Thence North 25°12'58" East 98.30 feet;

Thence North 24°59'09" East 15.05 feet;

Thence South 65°00'51" East 5.00 feet to the East line of said Parcel 1;

Thence South 24°59'09" West 15.06 feet along the East line of said Parcel 1;

Thence South 25°12'58" West 97.68 feet along the East line of said Parcel 1;

Thence South 10°56'56" West 100.96 feet along the East line of said Parcel 1 and Parcel 2;

Thence North 78°50'18" West 5.00 feet to the Point of Beginning.

The purpose of this legal description is to describe and easement, not create a separate tax lot.

EXHIBIT F

(Access Easement)

A perpetual easement over, upon, across, the Burdened Property (the "Access Easement") for purposes of access, ingress, egress and through travel, to, from, and for the benefit of the Benefitted Property, over and across the Road Right of Way, described below, as well as the right to pave, grade, install curbing and drainage, or otherwise improve that portion of the Burdened Property necessary to allow for pedestrian and vehicular access to the Benefitted Property from the Road Right of Way (such improvements, the "Grantor Improvements" and collectively, the "Access Easement Area"). The Grantee shall not construct or maintain any structures over the Access Easement Area, expect for pavement and associated improvements, but otherwise may use the Access Easement Area for any purpose that does not interfere with the Grantor's rights hereunder. All expenses of the construction, installation, use, operation, control, management, maintenance, modification, upgrade, repair or replacement of any Grantor Improvements shall be the responsibility of Grantor if the use of such improvement is exclusive to Grantor, or to the extent the use of the Grantor Improvements is shared with Grantee, shall be shared pro rata based on use; however, Grantor shall have the right to connect paved areas to, and to use any pavement. roadway, and associate access improvements constructed by Grantee on the Burdened Property for the general use of the Burdened Property at no cost to Grantor, other than the cost of making any desired connections to existing or planned roadways. Notwithstanding the foregoing, should any Grantor Improvements be damaged by the acts or omissions of Grantee or any of its agents, servants, employees or invitees or through the negligence of Grantee of any of its agents, servants, employees or invitees, Grantee shall bear all costs and expenses of repairing the damage and restoring the damaged property to its condition immediately before such damage. The Access Easement shall be appurtenant to and shall run with the Benefitted and Burdened Properties, and shall inure to the benefit of and bind the successors and assigns of Grantor and Grantee respectively. All of Grantor's rights under this Access Easement shall pass to Grantor's successors and assigns in and to the Benefitted Property, and all references to Grantor in this Access Easement shall be deemed to be references to such successors and assigns. All of Grantee's rights and obligations under the Access Easement shall pass to Grantee's successors and assigns in and to the Burdened Property, and all references to Grantee in this Access Easement shall be deemed to be references to such successors and assigns.

For the purposes of this Access Easement, Road Right of Way means the following:

A 50.00 foot wide road right-of-way easement over a portion of Parcels 1 and 2, Partition Plat 2015-21 Tillamook County Survey Records (as adjusted on Map B-3838. Tillamook County Survey Records), situated in the Southwest one-quarter of the Northwest one-quarter of Section 20, Township 3 North, Range 10 West of the Willamette Meridian, Tillamook County, Oregon, further described as follows:

Beginning at the Northwest corner of Vantage Road;

Thence North 00°30'48" West 28.93 feet;

Thence Northeasterly along the arc of a 75.00 foot radius curve to the right through a central angle of 78°33'11" a distance of 102.83 feet (chord bears North 38°45'48" East 94.96 feet);

Thence North 78°02'23" East 49.18 feet;

Thence Northeasterly along the arc of a 75.00 foot radius curve to the left through a central angle of 30°27'55" a distance of 39.88 feet (chord bears North 62°48'25" East 39.41 feet);

Thence North 47°34'28" East 35.58 feet;

Thence Northeasterly along the arc of a 125.00 foot radius curve to the right through a central angle of 11°51'37" a distance of 25.88 feet (chord bears North 53°30'17" East 25.83 feet);

Thence North 59°26'05" East 60.68 feet;

Thence Northeasterly along the arc of a 175.00 foot radius curve to the right through a central angle of 41°43'37" a distance of 127.45 feet (chord bears North 80°17'53" East 124.65 feet);

Thence South 78°50'18" East 30.06 feet;

Thence North 11°09'42" East 48.79 feet;

Thence Northwesterly along the arc of a 55.00 foot radius curve to the left through a central angle of 57°10'46" a distance of 54.89 feet (chord bears North 17°25'41" West 52.64 feet);

Thence North 46°01 '04" West 91.18 feet;

Thence Northeasterly along the arc of an 85.00 foot radius curve to the right through a central angle of 143°07'10" a distance of 212.32 feet (chord bears North 25°32'31" East 161.27 feet);

Thence South 82°53'54" East 105.96 feet;

Thence Northeasterly along the arc of a 175.00 foot radius curve to the left through a central angle of 16°39'51" a distance of 50.90 feet (chord bears North 88°46'11" East 50.72 feet);

Thence North 80°26'15" East 35.28 feet;

Thence Northeasterly along the arc of a 56.18 foot radius curve to the left through a central angle of 43°16'22" a distance of 42.43 feet (chord bears North 58°48'04" East 41.43 feet) to the North line of Parcel 1, Partition Plat 2015-21;

Thence North 88°11'58" East 2.05 feet along the North line of said Parcel 1 to the Northeast corner thereof;

Thence South 24°59'09" West 78.92 feet along the East line of said Parcel l;

Thence South 80°26'15" West 31.07 feet;

Thence Southwesterly along the arc of a 225.00 foot radius curve to the right through a central angle of 16°39'51" a distance of 65.44 feet (chord bears South 88°46'11" West 65.21 feet);

Thence North 82°53'54" West 105.96 feet;

Thence Southwesterly along the arc of a 35.00 foot radius curve to the left through a central angle of 143°07'10" a distance of 87.43 feet (chord bears South 25°32'31" West 66.41 feet);

Thence South 46°01'04" East 91.18 feet:

Thence Southeasterly along the arc of a 105.00 foot radius curve to the right through a central angle of 57°10'46" a distance of 104.79 feet (chord bears South 17°25'41" East 100.49 feet);

Thence South 11°09'42" West 48.79 feet:

Thence South 78°50'18" East 45.34 feet to the East boundary of Parcel 2, Partition Plat 2015-21;

Thence South 10°56' 56" West 12.19 feet along said East boundary;

Thence South 12°37'05" East 41.32 feet along said East boundary;

Thence North 78°50'18" West 142.11 feet:

Thence Southwesterly along the arc of a 125.00 foot radius curve to the left through a central angle of 41°43'37" a distance of 91.03 feet (chord bears South 80°17'53" West 89.04 feet);

Thence South 59°26'05" West 60.68 feet:

Thence Southwesterly along the arc of a 75.00 foot radius curve to the left through a central angle of 11°51 '37" a distance of 15.53 feet (chord bears South 53°30' 17" West 15.50 feet);

Thence South 47°34'28" West 35.58 feet;

Thence Southwesterly along the arc of a 125.00 foot radius curve to the right through a central angle of3°22'22" a distance of 7.36 feet (chord bears South 49°15'39" West 7.36 feet);

Thence South 38°44'12" East 19.98 feet;

Thence Southeasterly along the arc of a 70.00 foot radius curve to the left through a central angle of 64°58'04" a distance of 79.37 feet (chord bears South 71°13'14" East 75.19 feet);

Thence North 76°17'44" East 65.16 feet;

Thence Northeasterly along the arc of an 120.00 foot radius curve to the right through a central angle of 10°14'54" a distance of 21.46 feet (chord bears North 81°25'11" East 21.44 feet);

Thence North 86°32'38" East 50.04 feet;

Thence South 03°27'22" East 40.00 feet;

Thence South 86°32'38" West 50.04 feet;

Thence Southwesterly along the arc of an 80.00 foot radius curve to the left rough a central angle of 10°14'54" a distance of 14.31 feet (chord bears South 81°25' 11" West 14.29 feet);

Thence South 76°17'44" West 65.16 feet;

Thence Southwesterly along the arc of a 110.00 foot radius curve to the right through a central angle of 26°11'13" a distance of 50.28 feet (chord bears South 89°23'20" West 49.84 feet);

Thence North 67°27'24" West 38.43 feet;

Thence Northwesterly along the arc of a 110.00 foot radius curve to the right through a central angle of 18°39'32" a distance of 35.82 feet (chord bears North 48°03'59" West 35.66 feet);

Thence North 38°44' 12" West 26.32 feet;

Thence Southwesterly along the arc of a 125.00 foot radius curve to the right (radius bears North 20°24'25" West) through a central angle of 08°26'48" a distance of 18.43 feet (chord bears South 73°48'59" West 18.41 feet);

Thence South 78°02'23" West 49.18 feet:

Thence Southwesterly along the arc of a 25.00 foot radius curve to the left through a central angle of 78°33' 11" a distance of 34.28 feet (chord bears South 38°45'48" West 31.65 feet);

Thence South 00°30'48" East 28.93 feet to the Northeast corner of Vantage Road;

Thence South 89°29'12" West 50.00 feet along the North line of Vantage Road to the Point of Beginning.

The purpose of this legal description is to describe and easement, not create a separate tax lot.

EXHIBIT G

(Tree Easement)

A perpetual easement (the "Tree Easement") on and over the following portion of the Burdened Property for the maintenance of existing trees (the "Tree Easement Area") from and for the benefit of the Benefitted Property:

A 20.00 foot wide strip over a portion of adjusted Parcel 1 and adjusted Parcel 2, Partition Plat 2015-21 (Map B-3838), Tillamook County Survey Records, located in the Northwest one-quarter of Section 20, Township 3 North, Range 10 West of the Willamette Meridian, Tillamook County, Oregon, further described as follows:

The Westerly 20 .00' of even width; of said adjusted Parcel 1 and Parcel 2.

The purpose of this legal description is not to create a separate tax lot.

Grantee is prohibited from removing, cutting, pruning, or engaging in other activities which might damage the above ground portion, or underground root structure of those trees, any portion of the trunk of which is located in the Tree Easement Area (such trees, the "Trees"), except for (1) such periodic pruning of such Trees as may be recommended in writing by a certified arborist for the continued health of such Trees and approved by Grantor, which approval shall not be unreasonably withheld or delayed, or (2) with the written consent of Grantor, which may be withheld in the sole discretion of Grantor. Any removal, cutting, pruning, or other activities which damage or threaten to damage the above ground portion, or underground root structure of those trees,, shall be considered an unauthorized interference with Grantor's right to enjoy the Trees. Grantor shall be entitled to (1) all equitable remedied available at law to enjoin any actual or threatened prohibited activity and (2) damages in the amount of \$250,000.00 for each instance of prohibited activity, which amount shall be increased annually on January 1, 2022 and each January 1 thereafter by the Consumer Price Index, as defined below (the "Tree Liquidated Damages Amount"). By their signatures on this Deed, Grantor and Grantee acknowledge and agree that: (1) The Trees enhance the view from the Benefitted Property and provide valuable wind protection to the Benefitted Property; (2) Grantor would not transfer the Burdened Property without Grantee's agreement to forever maintain the Trees for the enjoyment by the owner of the Benefitted Property; (3) that due to the size and age of the Trees the replacement of the Trees with new plantings is an insufficient remedy; (4) that Grantor's damages for the occurrence of any prohibited activity will be difficult to determine, (3) that Grantee wishes to limit its liability for any such activity to a fixed and known dollar amount, and (4) that the Tree Liquidated Damages Amount represents a reasonable estimate for the same. The Tree Easement shall be appurtenant to and shall run with the Benefitted and Burdened Properties, and shall inure to the benefit of and bind the successors and assigns of Grantor and Grantee respectively. All of Grantor's rights under this Tree Easement shall pass to Grantor's successors and assigns in and to the Benefitted Property, and all references to Grantor in this Tree Easement shall be deemed to be references to such successors and assigns. All of Grantee's rights and obligations under the Tree Easement shall pass to Grantee's successors and assigns in and to the Burdened Property, and all references to Grantee in this Tree Easement shall be deemed to be references to such successors and assigns.

For the purposes of this easement, the term "Consumer Price Index" refers to the Consumer Price Index as published by the Bureau of Labor Statistics of the United States Department of Labor, U.S. City Average, All Items for Urban Consumers (1982-1984=100). If the CPI is hereafter converted to a different standard reference base or otherwise revised, the determination of the CPI adjustment shall be made with the use of such conversion factor, formula or table for converting the CPI, as may be published by the Bureau of Labor Statistics, or, if the bureau shall no longer publish the same, then with the use of such conversion factor, formula or table as may be published by an agency of the United States, or failing such publication, by a nationally recognized publisher of similar statistical information.