Tillamook County Planning Permit Documents Kilchis Porter Tidal Wetland Restoration Project October 17, 2019

The Nature Conservancy

Figures

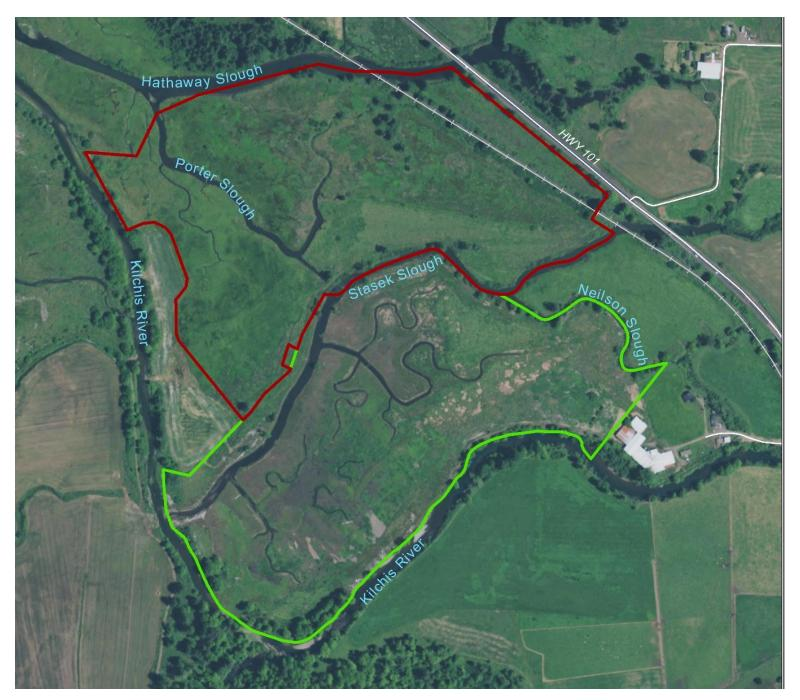


Figure 1. Kilchis Porter Project Area, Tillamook County Oregon.





Figure 2. FEMA FIRM Map of Project Area, Kilchis Porter Restoration, Map #41057C0576F, eff. 9/28/2018. Base flood elevation 12.5 feet.

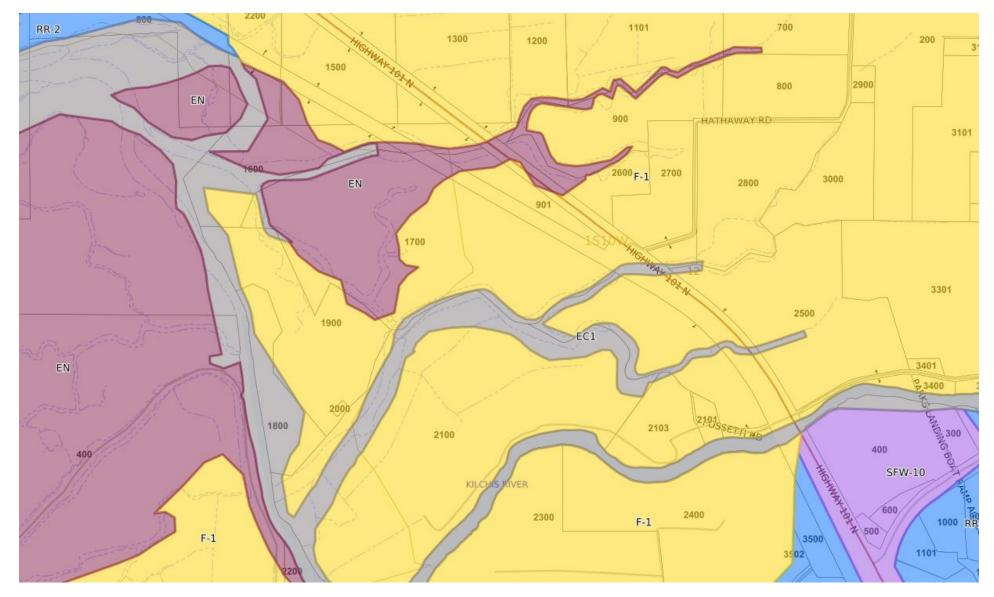


Figure 3. Tillamook County Zoning: Porter Tract and surrounding lands. Porter tract includes taxlots 1900, 1700 and 901. Restoration activities are largely confined to TL 1700 and 901. Zoning includes EN: Estuary Natural; EC1 Estuary Conservation 1; and F-1 Farmland.

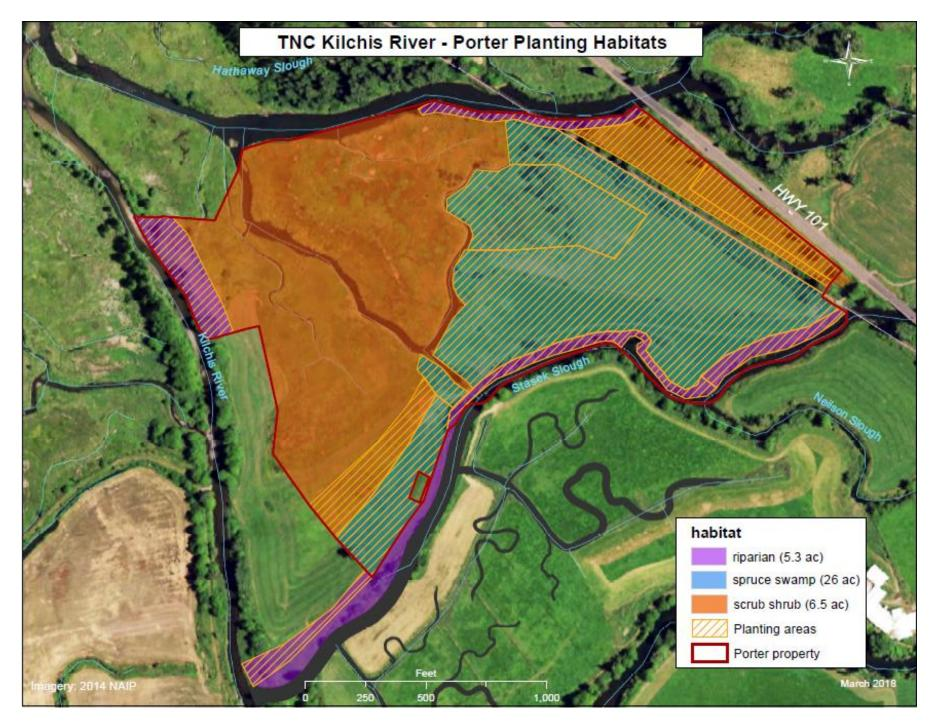


Figure 4 Kilchis Porter Habitats and Planting Areas, Tillamook County, Oregon



Figure 5. Native Tidal Wetlands, Kilchis Porter Project Area