DEPARTMENT OF COMMUNITY DEVELOPMENT BUILDING, PLANNING & ON-SITE SANITATION SECTIONS



Land of Cheese, Trees and Ocean Breeze

1510 – B Third Street Tillamook, Oregon 97141 www.tillamook.or.us Building (503) 842-3407 Planning (503) 842-3408 Sanitation (503) 842-3409 FAX (503) 842-1819 Toll Free 1(800) 488-8280

NOTICE OF ADMINISTRATIVE REVIEW PARTITION REQUEST #851-22-000434-PLNG: SLAB, LLC & ONION PEAK DESIGN

NOTICE TO MORTGAGEE, LIENHOLDER, VENDOR OR SELLER: ORS 215 REQUIRES THAT IF YOU RECEIVE THIS NOTICE, IT MUST BE PROMPTLY FORWARDED TO THE PURCHASER

Date of Notice: February 17, 2023

Notice is hereby given that the Tillamook County Department of Community Development is considering the following:

#851-22-000434-PLNG: A partition request to create three (3) residential parcels. Located within the unincorporated community of Oceanside and accessed via Hillsdale Street, a county-maintained road, plus Avalon Way and Central Street, both local access roads. The subject property is designated as Tax Lot 205 of Section 30CA, Township 1 South, Range 10 West of the Willamette Meridian, Tillamook County Oregon. The subject property is zoned Residential Oceanside (ROS). The property owner is Slab, LLC. The applicant is Onion Peak Design.

Written comments received by the Department of Community Development **prior to 4:00p.m. on March 3, 2023,** will be considered in rendering a decision. Comments should address the attached criteria upon which the Department must base its decision. Notice of the application, a map of the subject area, and the applicable criteria are being mailed to all property owners within 250 feet of the exterior boundaries of the subject property for which an application has been made and other appropriate agencies at least 14 days prior to this Department rendering a decision on the request. The decision will be rendered no sooner than March 6, 2023.

A copy of the application, along with a map of the request area and the applicable criteria for review are available for inspection on the Tillamook County Department of Community Development website: <u>www.co.tillamook.or.us/commdev/landuseapps</u> and is also available for inspection at the Department of Community Development office located at 1510-B Third Street, Tillamook, Oregon 97141.

If you have any questions about this application, please call the Department of Community Development at 503-842-3408 or arimoldi@co.tillamook.or.us.

Sincerely,

Angela Rimoldi, Planning Permit Technician

Sarah Absher, CFM, Director

Enc. Vicinity, Zoning, & Assessor Maps Applicable Ordinance Criteria

REVIEW CRITERIA

TILLAMOOK COUNTY LAND USE ORDINANCE

SECTION 3.310: RESIDENTIAL OCEANSIDE (ROS) ZONE

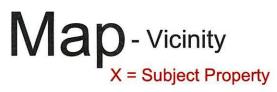
- (4) STANDARDS: Land divisions and development in the ROS zone shall conform to the following standards, unless more restrictive supplemental regulations apply:
 - (a) The minimum lot size for permitted uses shall be 7,500 square feet where the slope averages less than 19 percent. Where the slope averages from 19 to 29 percent the minimum lot size shall be 10,000 square feet, and where the slope averages greater than 29 percent, the minimum lot size shall be 20,000 square feet, except that in both of theses sloped areas and in unsewered or geologic hazard areas, a larger minimum may be required. [Refer to Article V Exceptions for existing legally platted lots and parcels]
 - (b) The minimum lot width shall be 60 feet.
 - (c) The minimum lot depth shall be 75 feet.
 - (d) The minimum front yard setback shall be 20 feet.
 - (e) The minimum side yard setback shall be 5 feet; on the street side of a corner lot, it shall be 15 feet.
 - (f) The minimum rear yard setback shall be 20 feet; on a corner lot, it shall be 5 feet.
 - (g) All setback standards may be subject to the exceptions in Tillamook County Land Use Ordinance Section 5.110.

TILLAMOOK COUNTY LAND DIVISION ORDINANCE

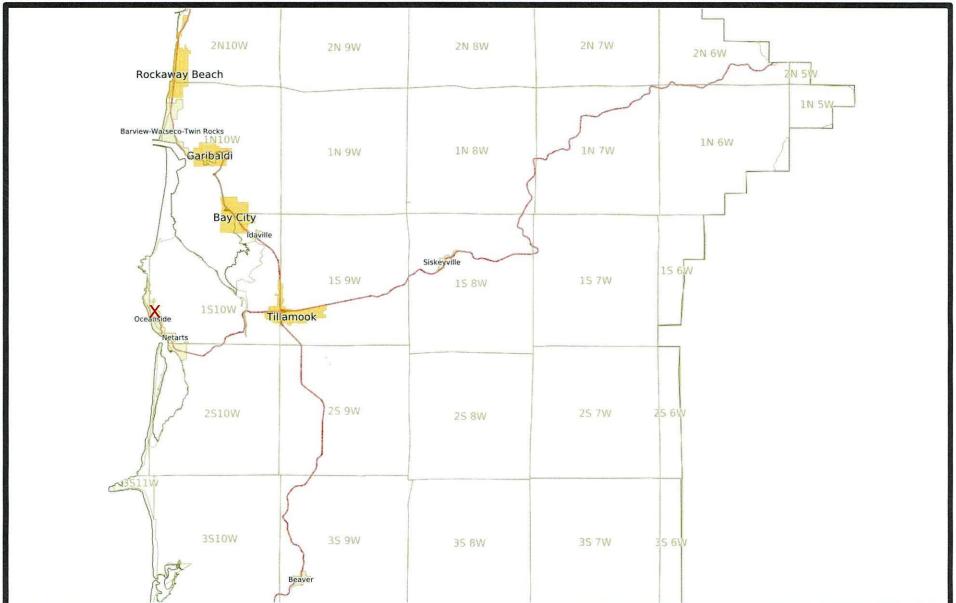
SECTION 070: PRELIMINARY PLAT APPROVAL CRITERIA

(1) Approval Criteria. The Approval Authority (Director for partitions and Planning Commission for subdivisions) may approve, approve with conditions or deny a preliminary plat. The Approval Authority decision shall be based on findings of compliance with all of the following approval criteria:

- (a) The land division application shall conform to the requirements of this ordinance;
- (b) All proposed lots, blocks, and proposed land uses shall conform to the applicable provisions of the Land Use Ordinance Article 3 Zone Regulations and the standards in Section 150 of this ordinance;
- (c) Access to individual lots, and public improvements necessary to serve the development, including but not limited to water, sewer and streets, shall conform to the standards in Sections 150 and 160 of this ordinance;
- (d) The proposed plat name is not already recorded for another subdivision, does not bear a name similar to or pronounced the same as the name of any other subdivision within the County, unless the land platted is contiguous to and platted by the same party that platted the subdivision bearing that name or unless the party files and records the consent of the party that platted the contiguous subdivision bearing that name;
- (e) The proposed streets, utilities, and surface water drainage facilities conform to Tillamook County's adopted master plans and applicable engineering standards and, within Unincorporated Community Boundaries, allow for transitions to existing and potential future development on adjacent lands. The preliminary plat shall identify all proposed public improvements and dedications;
- (f) All proposed private common areas and improvements, if any, are identified on the preliminary plat and maintenance of such areas is assured through appropriate legal instrument;
- (g) Provisions for access to and maintenance of off-right-of-way drainage, if any;
- (h) Evidence that any required State and Federal permits, as applicable, have been obtained or can reasonably be obtained prior to development; and
- (i) Evidence that improvements or conditions required by the road authority, Tillamook County, special districts, utilities, and/or other service providers, as applicable to the project, have been or can be met, including but not limited to:
 - (i) Water Department/Utility District Letter which states that the partition or subdivision is either entirely excluded from the district or is included within the district for purposes of receiving services and subjecting the partition or subdivision to the fees and other charges of the district.
 - (ii) Subsurface sewage permit(s) or site evaluation approval(s) from the appropriate agency.



MOOSEMAPPING

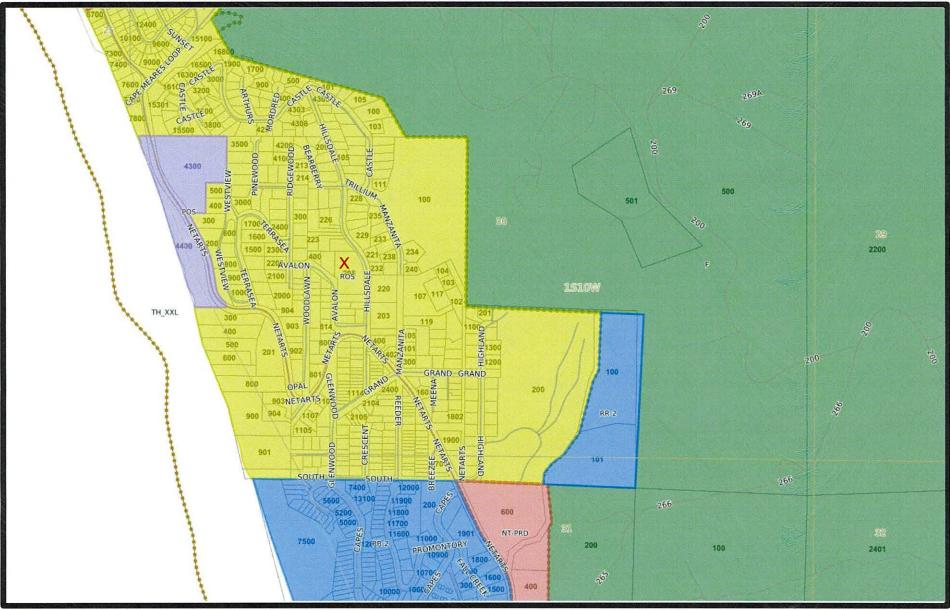


Generated with the GeoMOOSE Printing Utilities





MOOSEMAPPING



Generated with the GeoMOOSE Printing Utilities



City: Nehalem

Name: Onion Peak Design Address: 11460 Evergreen Way

Email: erick.opd@gmail.com

Address: 7933 Denver Ave

Email: espedal@comcast.net

1S

Township

Property Owner

Site Address: N/A Map Number:

Land Division Type:

Name: Slab LLC

City: Portland

Location:

Tillamook County Department of Community Development 1510-B Third Street. Tillamook, OR 97141 Tel: 503-842-3408 1

www.co.tillamook.or.us

LAND DIVISION APPLICATION

Date Stamp 1 3 2022 **Applicant** □ (Check Box if Same as Property Owner) Phone: 503-440-4403 Approved Denied State: OR Zip: 97131 Received by: Receipt #: 129451 Fees: Permit No: Phone: 503-515-3595 851-22-000-12-PLNG State: OR Zip: 97217 10W 30 CA 205 Range Section Tax Lot(s) Partition (Two or Three Lots, Type II) Subdivision (Four or More Lots, Type III) Preliminary Plat (Pages 1-2) □ Final Plat (Page 3) **General Information** □ Fifteen (15) legible "to scale" hard copies

Fax: 503-842-1819

OFFICE USE ONLY

PRELIMINARY PLAT (LDO 060(1)(B)) □ For subdivisions, the proposed name. □ Parcel zoning and overlays □ Date, north arrow, scale of drawing. □ Title Block □ One digital copy □ Location of the development □ Clear identification of the drawing as sufficient to development sufficient to "Preliminary Plat" and date of preparation define its location, boundaries, and a □ Name and addresses of owner(s), legal description of the site. developer, and engineer or surveyor **Existing Conditions** □ Existing streets with names, right-of-□ Ground elevations shown by □ Other information: way, pavement widths, access points. contour lines at 2-foot vertical interval. Such ground elevations □ Width, location and purpose of shall be related to some established existing easements benchmark or other datum □ The location and present use of all approved by the County Surveyor structures, and indication of any that □ The location and elevation of the will remain after platting. closest benchmark(s) within or Location and identity of all utilities on adjacent to the site and abutting the site. If water mains and sewers are not on site, show □ Natural features such as drainage distance to the nearest one and how ways, rock outcroppings, aquifer recharge areas, wetlands, marshes, they will be brought to standards beaches, dunes and tide flats □ Location of all existing subsurface □ For any plat that is 5 acres or larger. sewerage systems, including drainfields and associated easements the Base Flood Elevation, per FEMA Flood Insurance Rate Maps

Land Division Permit Application

Rev. 9/11/15

- Proposed lots, streets, tracts, open space and park land (if any); location, names, right-of-way dimensions, approximate radius of street curves; and approximate finished street center line grades. All streets and tracts that are being held for private use and all reservations and restrictions relating to private tracts identified
- Location, width and purpose of all proposed easements
- Proposed deed restrictions, if any, in outline form
- Approximate dimensions, area calculation (in square feet), and identification numbers for all proposed lots and tracts

Proposed Development

- Proposed uses of the property, including all areas proposed to be dedicated as public right-of-way or reserved as open space
- On slopes exceeding an average grade of 10%, as shown on a submitted topographic survey, the preliminary location of development on lots demonstrating that future development can meet minimum required setbacks and applicable engineering design standards
- Preliminary utility plans for sewer, water and storm drainage when these utilities are to be provided

- The approximate location and identity of other utilities, including the locations of street lighting fixtures, as applicable
- Evidence of compliance with applicable overlay zones, including but not limited to the Flood Hazard Overlay (FH) zone
- Evidence of contact with the applicable road authority for proposed new street connections
- Certificates or letters from utility companies or districts stating that they are capable of providing service to the proposed development

Additional Information Required for Subdivisions

- □ Preliminary street layout of undivided portion of lot
- Special studies of areas which appear to be hazardous due to local geologic conditions
- Where the plat includes natural features subject to the conditions or requirements contained in the County's Land Use Ordinance, materials shall be provided to demonstrate that those conditions and/or requirements can be met
- Approximate center line profiles of streets, including extensions for a reasonable distance beyond the limits of the proposed Subdivision, showing the proposed finished grades and the nature and extent of construction

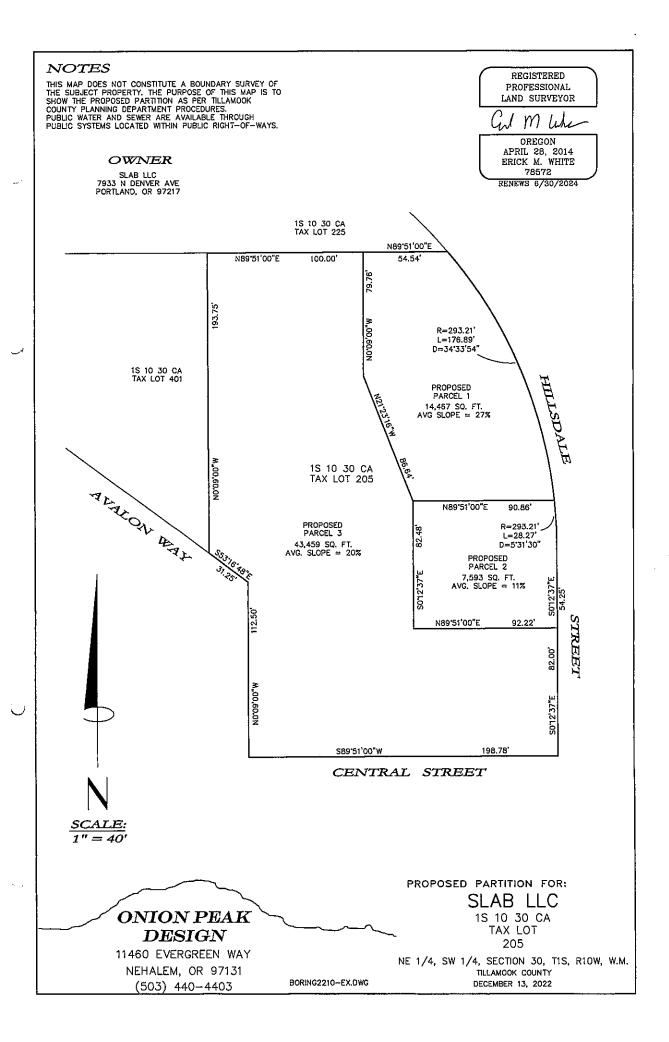
- □ Profiles of proposed drainage ways
- In areas subject to flooding, materials shall be submitted to demonstrate that the requirements of the Flood Hazard Overlay (FHO) zone of the County's Land Use Ordinance will be met
- If lot areas are to be graded, a plan showing the nature of cuts and fills, and information on the character of the soil
- Proposed method of financing the construction of common improvements such as street, drainage ways, sewer lines and water supply lines

FINAL PLAT (LDO 090(1)) Certificates: Date, scale, north arrow, legend, highways, and railroads contiguous to the plat perimeter □ Title interest & consent Water Description of the plat perimeter Dedication for public use Dedication for public Works □ The names and signatures of all interest holders in Engineering/Survey the land being platted, and the surveyor Monuments of existing surveys identified, related □ Additional Information: to the plat by distances and bearings, and referenced to a document of record Exact location and width of all streets, pedestrian ways, easements, and any other rights-of-way Easements shall be denoted by fine dotted lines, and clearly identified as to their purpose □ Provisions for access to and maintenance of offright-of-way drainage □ Block and lot boundary lines, their bearings and lengths □ Block numbers □ Lot numbers □ The area, to the nearest hundredth of an acre, of each lot which is larger than one acre □ Identification of land parcels to be dedicated for any purpose, public or private, so as to be distinguishable from lots intended for sale

Authorization

This permit application does not assure permit approval. The applicant and/or property owner shall be responsible for obtaining any other necessary federal, state, and local permits. Within two (2) years of final review and approval, all final plats for land divisions shall be filed and recorded with the County Clerk, except as required otherwise for the filing of a plat to lawfully establish an unlawfully created unit of land. The applicant verifies that the information submitted is complete, accurate, and consistent with other information submitted with this application.

<u>12/7/2022</u> 12/13/22 Property Owner (*Required Applicant Signature



OCEANSIDE WATER DISTRICT P.O. BOX 360 OCEANSIDE, OR 97134 PHONE (503) 842-0370 Oceansidewaterdistrict@gmail.com OWD-Oregon.org

Tillamook Co. Department of Community Development 1510 Third St., Suite B Tillamook, OR. 97141

DATE: 1/19/23

TO: TILLAMOOK CO. ONE-STOP PERMIT COUNTER

RE: WATER AVAILABILITY

I confirm that water service is available to the following lot(s) within our District, availability is contingent on the approval of, and installation of, a 2" line extension at the property owner's expense.

Tax Lot: 1S 10 W 30 CA 205

This property is classified as a Single Family Dwelling. If changing the classification of this dwelling, this Water Availability letter is null and void.

Availability letter is void after 12 months from the date of issuance.

According to our records, the legal owner is: SLAB LLC BY SCOTT ESPEDAL 7933 N DENVER AVE PORTLAND, OR 97217-6505 (503) 515-3595 espedal@comcast.net

This letter shall not create a liability on the part of Tillamook County, or by an officer, or employee thereof, for the services described above.

If you have any questions, please feel free to contact our office.

Sincerely,

David Nordman, District Manager cc: Property owner

NETARTS-OCEANSIDE SANITARY DISTRICT 1755 CAPE MEARES LP. RD. W. TILLAMOOK, OR. 97141 PHONE (503)842-8231 FAX (503)842-3759

Tillamook Co. Department of Community Development 1510 Third St., Suite B Tillamook, OR. 97141 (503) 842-3408

<u>کار او ا</u>

DATE: February 28, 2022

TO: TILLAMOOK COUNTY ONE-STOP PERMIT COUNTER

RE: SEWER AVAILABILITY

I confirm that sanitary sewer service is available to the following lot(s) within our District: Tax Lot 1S10 30CA 00205. This Sewer Availability letter is for a Single Family Dwelling, only.

Availability letter is void after 12 months from the date of issuance.

According to our records, the legal owner is: Slab, LLC. 7933 N. Denver Ave. Portland, OR. 97217.

Sanitary Sewer service is available to the above Tax Lot, but the District does not guarantee that a stub is provided. However, according to the District As-Built map, a stub should be provided.

If the service lateral is to be installed, all at the property owner's expense, the District will require the following:

- (a) Secure a permit for utility work in a public road right-of-way.
- (b) Minimum 24-hour notice prior to start of work.
- (c) Representative of Sanitary District present to inspect installation of the new service lateral.
- (d) Notification of all emergency services if road is closed or blocked during installation of the new main service lateral.
- (e) Coordinate work with any effected neighboring property owners, so as to minimize inconvenience if road is closed or blocked.
- (f) The use of 4" diameter PVC ASTM-3034 pipe for the new service lateral.
- (g) The use of a Romac Sanitary Sewer Saddle. Attached, please find Cut-sheet #418 from our Design Standards, in regards to service saddle connection to existing sewers.

For the lateral from the house to the new stub, the following applies:

- 1. District requires that property owner/contractor follow APWA Specifications.
- District requires a Clean-out on the property line, using Schedule 3034 ASTM Pipe with a screw on cap. The Clean-out shall be permanently identified. Attached, please find Cut-sheet #416.
- 3. District requires a protective cover if in driveway or a parking zone.
- 4. It is the responsibility of the property owner to ensure that a copy of the Sewer Availability letter is given to the Contractor.
- 5. Inspection and testing of the installation shall be done by the Tillamook County Plumbing Inspector in accordance with County requirements.
- 6. Contractor is responsible for contacting the Tillamook County Inspector to inspect the service lateral.
- 7. Contractor is responsible for notifying the District to inspect the service lateral connection prior to backfilling. An Inspection Fee will be billed to the property owner at that time.
- 8. Contractor is responsible for notifying the District office within 5 working days of the service lateral inspection (that is done by Tillamook County Inspector). Failure to notify the District in the allotted time will result in a \$10.00 per working day fine on the Contractor.

Failure to notify the District for an inspection of the connection, prior to backfilling, will result in one or all of the following fines and/or fees, per District Ordinances:

- \$500.00 Fine for Illegal Connection to the sanitary sewer system.
- \$10.00 per working day fine on the Contractor (as stated up above).
- A regular User Fee shall be charged to the account plus an amount equal to the regular User Fee, so that the total amount will be double the current established charge for the type of service provided. This charge shall be effective on the date of connection to the public sewer system and shall continue until such time as the account is brought current.

The current System Development Charge fee of \$9,869.00 per Single Family Dwelling will be **due to the Netarts-Oceanside Sanitary District upon issuance of an approved Building Permit** by the Tillamook County Departement of Community Development. The District requires that a copy of the approved building permit be sent to the Netarts-Oceanside Sanitary District.

This letter shall not create a liability on the part of Tillamook County, or by an officer, or employee thereof, for the services described above.

Daniel A. Mello, District Superintendent cc: Property Owner sewaveld

RECORDING REQUESTED BY:

TICOR TITLE

630 Bond St. Astoria, OR 97103

GRANTOR'S NAME: Richard D. Baird, Suzanne Clark, and Cory A. Baird

GRANTEE'S NAME: SLAB LLC

AFTER RECORDING RETURN TO: Order No.: 360421007379-DVM Barry Boring SLAB LLC 7933 N Denver Ave Portland, OR 97217

SEND TAX STATEMENTS TO: SLAB LLC 7933 N Denver Ave Portland, OR 97217

APN: 395541 Map: 1S10 30CA 00205 Vacant Land on Hillsdale Street, Oceanside, OR 97134 Tillamook County, Oregon 11/08/2021 11:02:00 AM DEED-DWARR \$20.00 \$11.00 \$10.00 \$61.00 - Total =\$102.00 1 heroby certify that the within Instrument was received for record and recorded in the County of Tillamook, State of Oregon. Tassi O'Neli. Tillamook County Clerk

Tassi O'Neil, Tillamook County Clerk

SPACE ABOVE THIS LINE FOR RECORDER'S USE

STATUTORY WARRANTY DEED

Richard D. Baird, Cory A. Baird, and Suzanne Clark, as tenants in common, Grantor, conveys and warrants to SLAB LLC, an Oregon limited liability company, Grantee, the following described real property, free and clear of encumbrances except as specifically set forth below, situated in the County of Tillamook, State of Oregon:

SEE EXHIBIT "A" ATTACHED HERETO AND MADE A PART HEREOF

THE TRUE AND ACTUAL CONSIDERATION FOR THIS CONVEYANCE IS ONE HUNDRED FIFTY-FIVE THOUSAND AND NO/100 DOLLARS (\$155,000.00). (See ORS 93.030).

Subject to:

TICOR TITLE" 34 0421 107379

Rights of the public to any portion of the Land lying within the area commonly known as Hillsdale Street, Central Street, and Avalon Way.

Easements for utilities over and across the premises formerly included within the boundaries of various streets, now vacated, if any such exist.

Any easements or rights of way for existing utilities or other rights of way over those portions of said Land lying within the public right of way vacated by resolution or ordinance

Recording Date:	September 9, 2002
Recording No:	Book 439, page 425
Affects:	Vacated Glenwood Street

BEFORE SIGNING OR ACCEPTING THIS INSTRUMENT, THE PERSON TRANSFERRING FEE TITLE SHOULD INQUIRE ABOUT THE PERSON'S RIGHTS, IF ANY, UNDER ORS 195.300, 195.301 AND 195.305 TO 195.336 AND SECTIONS 5 TO 11, CHAPTER 424, OREGON LAWS 2007, SECTIONS 2 TO 9 AND 17, CHAPTER 855, OREGON LAWS 2009, AND SECTIONS 2 TO 7, CHAPTER 8, OREGON LAWS 2010. THIS INSTRUMENT DOES NOT ALLOW USE OF THE PROPERTY DESCRIBED IN THIS INSTRUMENT IN VIOLATION OF APPLICABLE LAND USE LAWS AND REGULATIONS. BEFORE SIGNING OR ACCEPTING THIS INSTRUMENT, THE PERSON ACQUIRING FEE TITLE TO THE PROPERTY SHOULD CHECK WITH THE APPROPRIATE CITY OR COUNTY PLANNING DEPARTMENT TO VERIFY THAT THE UNIT OF LAND BEING TRANSFERRED IS A LAWFULLY ESTABLISHED LOT OR PARCEL, AS DEFINED IN ORS 92.010 OR 215.010, TO VERIFY THE APPROVED USES OF THE LOT OR PARCEL, TO DETERMINE ANY LIMITS ON LAWSUITS AGAINST FARMING OR FOREST PRACTICES, AS DEFINED IN ORS 30.930, AND TO INQUIRE ABOUT THE RIGHTS OF NEIGHBORING PROPERTY OWNERS, IF ANY, UNDER ORS 195.300, 195.301 AND 195.305 TO 195.336 AND SECTIONS 5 TO 11, CHAPTER 424, OREGON LAWS 2007, SECTIONS 2 TO 9 AND 17, CHAPTER 855, OREGON LAWS 2009, AND SECTIONS 2 TO 7, CHAPTER 8, OREGON LAWS 2010.

State of _____ County of ____ amor O 2021 by Richard D. Baird and This instrument was acknowledged before me on Suzanne Clark Notary Public - State of Oregon OFFICIAL STAMP DANIELLA VELAZQUEZ-MARTINEZ NOTARY PUBLIC-OREGON COMMISSION NO. 974561 MY COMMISSION EXPIRES MAY 08, 2022 422 My Commission Expires:

Notary - Jurat Seller SSCORPD5194.doc / Updated: 09.23.19

.

.

,

Printed: 10.26.21 @ 01:28 PM by DVM OR-TT-FTCS-02743.473629-360421007379



IN WITNESS WHEREOF, the undersigned have executed this document on the date(s) set forth below.

125/2 16 Dated: \mathcal{P} rel K. Richard D. Baird Last Suza ine Clark ¢ < Gor A. Baird

OR State of _ County of TITUMODY

ι.

10 25 207 This instrument was acknowledged before me on and Coly A. Baird. by Richard D. Baird, Suzenno Clark, Notary Public - State of Oregon 3 2022 0 D My Commission Expires: OFFICIAL STAMP DANIELLA VELAZQUEZ-MARTINEZ NOTARY PUBLIC-OREGON COMMISSION NO. 974561 MY COMMISSION EXPIRES MAY 08, 2022

÷.



.

.

Parcel 2 of PARTITION PLAT NO. 1995-013, situated in the Southwest quarter of Section 30, Township 1 South, Range 10 West, Willamette Meridian, County of Tillamook, State of Oregon, recorded April 12, 1995 in Partition Plat Cabinet B435-2, Tillamook County Records; together with that portion of vacated Glenwood Street which inures by law.

.

<u>`</u>, ,

•

BOOK 439 PAGE 425

. 1

「日本のないのないないないない」とないないないとう

AFTER RECORDING RETURN TO & RETURN ALL TAX STATEMENTS TO:

<u>R1S R10W Sec 30CA Tax Lot 205</u> David S, Baird * 5585 Castle Dr Tillamook, OR 97141 R1S R10W Sec 30CA Tax Lot 200 Ocean Pines Ltd ↔ PO Box 116 Oceanside, OR 97134

R1S R10W Sec 30CA Tax Lot 401 Geraid G. & Carol Palmer * 1800 Pearl St #6 Tillamook, OR 97141

この、ことなるななないとのなどのないないで、あたいのないないないないないないないないないないないないないです。

「中国市中国大学の学校の時代日本には大学校では、1990年代の学校の学校では、1990年代により、1990年代にあったが、1990年代の日本のでは、1990年では、1990年代によった。1990年代

BEFORE THE BOARD OF COUNTY COMMISSIONERS FOR TILLAMOOK COUNTY, OREGON

In The Matter of the Vacation of a Portion of Glenwood Street in the Avalon Subdivision in the Community of Oceanside, Tillamook County, Oregon

ORDER 02-85

This matter coming to be heard at a regular meeting of the Board of Commissioners, ("Board") at which time it appears that Road Vacation Petition #510 was filed April 12, 2002 in accordance with ORS 368.341, and,

The legal description of the proposed road vacation is as follows:

"A portion of Glenwood Street in the recorded plat of AVALON, located in the Southwest Quarter of Section 30, Township 1 South, Range 10 West of the Willamette Meridian, Tillamook County, Oregon, the said portion being all that portion of Glenwood Street which lays northerly of the easterly extension of the south line of Block 25, AVALON, and southerly of a straight line connecting the northwest corner of Lot 13, Block 22, to the northeast corner of Lot 26, Block 25, AVALON.

The Tillamook County Board of Commissioners Finds That:

- 1. The Road Vacation Petition #510 was properly filed with the Tillamook County Clerk on April 12, 2002 in accordance with ORS 368.341, and
- 2. The petitioners, David S. Baird, Gerald G. & Carol Palmer and Ocean Pines Ltd., own 100% of the properties abutting the proposed road vacation, and
- 3. The portion of road described above is a legal Public Road and is not currently used for public travel, and
- 4. The Tillamook County Director of Public Works has prepared and filed with the Board a written report which includes his assessment that the proposed vacation would be in the public interest, in accordance with ORS 368.346(1), and
- 5. Therefore, after considering the Tillamook County Public Works Engineer's Report, testimony, records and files regarding this matter, the Board determines that the proposed vacation of the portion of road described above is in the public interest.

Page 1 of 2

RECORDING REQUESTED BY

٠.

Ś

a serve her

The set where is the

とう、10月1日に、大川道のかい、加速なたったはないので、日本市はない

小田田田 あいがい ないない ひかん ちゅうちゅう ちゅう

į

THEREFORE, IT IS HEREBY ORDERED THAT:

- 6. Tillamook County reserves, to the respective utilities with existing lines in the vacated area, appropriate utility easements for their use and maintenance of those existing lines.
- 7. The portion of road described above shall be and is now vacated.
- 8. The Petitioner shall pay all of the costs associated with the recording of this vacation order. Upon payment of these fees, the Board shall cause this order to be recorded with the County Clerk and filed with the County Surveyor and the County Assessor. If the adjoining property owners have not paid the fees within 30 days after this order is signed, this order shall become null and void.

shall become null and void.	,		. }			
DATED THIS 4 DAY OF	1 per	Vinde	u)	, 2002	1	
BOARD OF COUNTY COMMISSIONERS FOR TILLAMOOK COUNTY, OREGON		Ауе	Nay	Abst	ain/Absent	
Charles J Hurliman, Chairperso	n	<u>~</u>			_/	
Tim Josi, Vice-Chairperson			<u></u>	<u> </u>	11	
Paul Q. Hannaman Paul A. Hanneman, Commissioner		~	<u>_</u>	<u> </u>	_/	-
ATTEST: Tassi O'Neil, County Clerk		APPROVI	DAS TO	FORM:	:	
BY: And Mujah		William County	n KJ Sar Counsel	gent		-
				•	ЕРИТҮ 18.80	10.90 1.00 9.56 1.80 9.90
		instrumen ed in the Creaon.	105	425	Hite Land	
200	685	hereby certify that the within instrument was received for record and recorded in the County of Iillamook. State of Green.	Hd SS	-		Le L
Constant and Constant	02412289	that the record an	ດປ	9 PAGE		
Page		certify Yed for 1 mtv of Ti	6 °L	DK 439	P. HE	*
		[hereby receiv	SEPT.	800K	TASSI	A&T ADMIN CERTU OLISF
۶.				4 		
•				•		
				•		•
				,		