# Tillamook County Public Works—Road Department FY 23/24 AYear In Review


### OVERCOMING ASPHAET SUPPLY CHALLENGES—SUMMER PAVING 2023



# DERRICK ROAD DISPERSED CAMPGROUNG PAVING




#### DERRICK ROAD—PARTNERSHIP WITH U.S. FOREST SERVICE



#### DERRICK ROAD—PARTNERSHIP WITH U.S. FOREST SERVICE

# DERRICK ROAD FINAL RESULT







#### PAVING MUNSON CREEK ROAD



#### PAVING MUNSON CREEK ROAD



#### PAVING MUNSON CREEK ROAD

# MUNSON CREEK ROAD FINAL RESULT



# SANDLAKE ROAD PAVING









# SANDLAKE ROAD FINAL RESULT



# PAVING TONE ROAD

288 TRAIL MAX

### PRE-PAVING








# MISCELLANEOUS SUMMER PAVING

### BROOKFIELDAVENUE



### SUPPRESS ROAD



# TILLAMOOK SHOPYARD MAINTENANCE



### MAINTENANCE ON TILLAMOOK SHOPYARD ENTRANCE



### MAINTENANCEON TILLAMOOK SHOPYARD ENTRANCE



#### FRESH CONCRETE FOR THE MECHANIC SHOP



### MAINTAINING SAFETY—STOP SIGN REPLACEMENT IN PROGRESS



### MAINTAINING SAFETY—SERVICING PERSONNEL HOIST



### MAINTAINING SAFETY—EQUIPMENT REPAIR





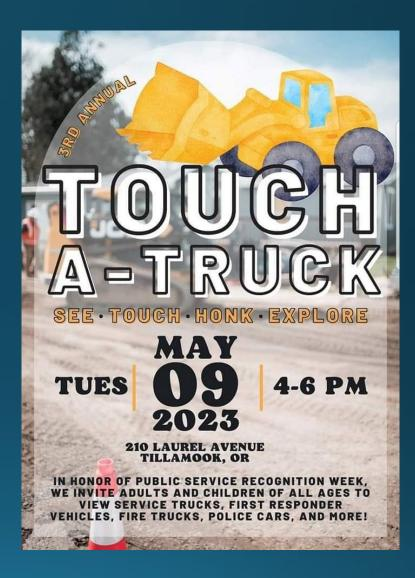
### MAINTAINING SAFETY—ROAD DEBRIS REMOVAL



# FOR THE COMMUNITY

34









#### TOUCH-A-TRUCK 2023

# TOUCH-A-TRUCK 2023



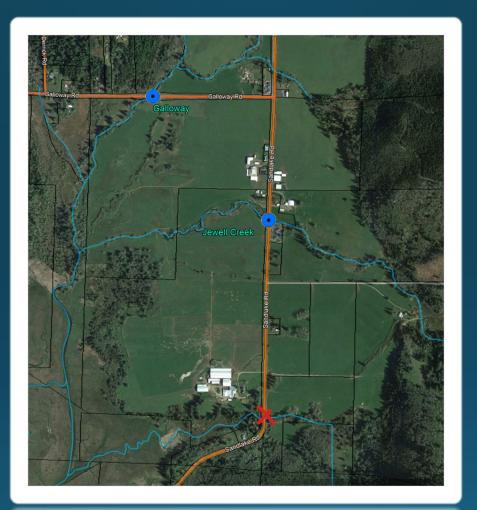


#### CREW MEMBERS—TOUCH-A-TRUCK 2023


### SOLID WASTE HAZARD/ENCAMPMENT CLEANUP—TILLAMOOK RIVER ROAD



### SANDLAKE CULVERT MILE POINT 6.23


















## PEARL STREET DRAINAGE

47



#### PEARL STREET DRAINAGE CONSTRUCTION



#### PEARL STREET DRAINAGE EASEMENT—GRAVEL CATCH BASIN AND PIPE INSTALLATION NOVEMBER 2023



#### PEARL STREET DRAINAGE EASEMENT—CATCH BASIN COMPLETE JANUARY 2024



## GREEN CREEK BRIDGE

51











### GREEN CREEK BRIDGE FINAL RESULT



### GREEN CREEK BRIDGE FINAL RESULT





## SAMSON CREEK BRIDGE




















### SAMSON CREEK BRIDGE FINAL RESULT







## HUGHEY CREEK CULVERT

70











### HUGHEY CREEK CULVERT FINAL RESULT





## HUGHEY CREEK CULVERT FINAL RESULT

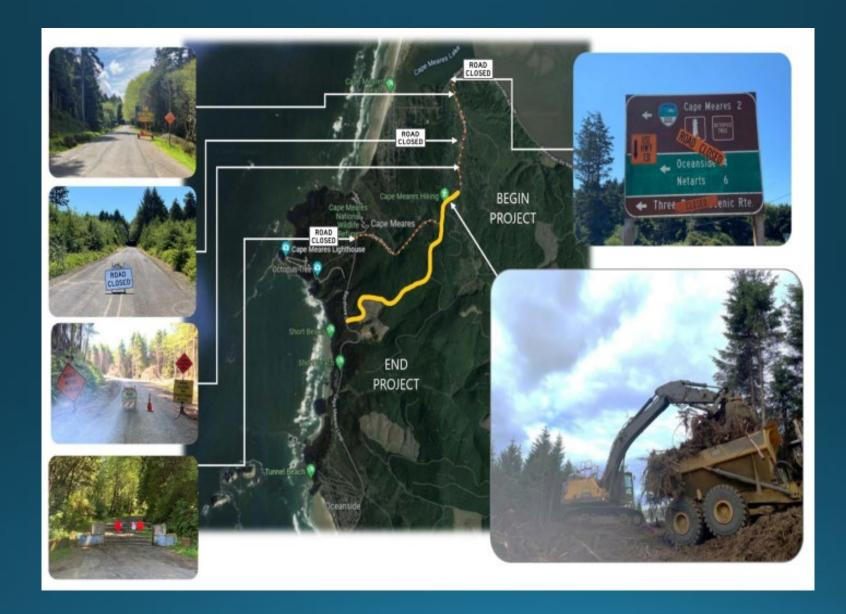
### HUGHEY CREEK CULVERT FINAL RESULT



## CAPE MEARES LOOP REALIGNMENT



U.S. Department of Transportation


























# BLAINE ROAD MILE POINT 10.3













## BIG TROUT BRIDGE




#### BIG TROUT BRIDGE—DECEMBER 2022 DAMAGE AND EROSION




#### BIG TROUT BRIDGE—DECEMBER 2022 DAMAGE, EROSION AND REPAIR



















# DECEMBER 2023 STORM

iii iii













### BIG TROUT BRIDGE—JANUARY 2024



### BIG TROUT BRIDGE—JANUARY 2024



### BIG TROUT BRIDGE—JANUARY 2024

## CRYSTAL CREEK EMERGENCY BRIDGE REPAIR
























CRYSTAL CREEK EMERGENCY BRIDGE REPAIR FINAL RESULT




CRYSTAL CREEK EMERGENCY BRIDGE REPAIR FINAL RESULT



# 2023 SANDLAKE ROAD SLIDE MP 10.6



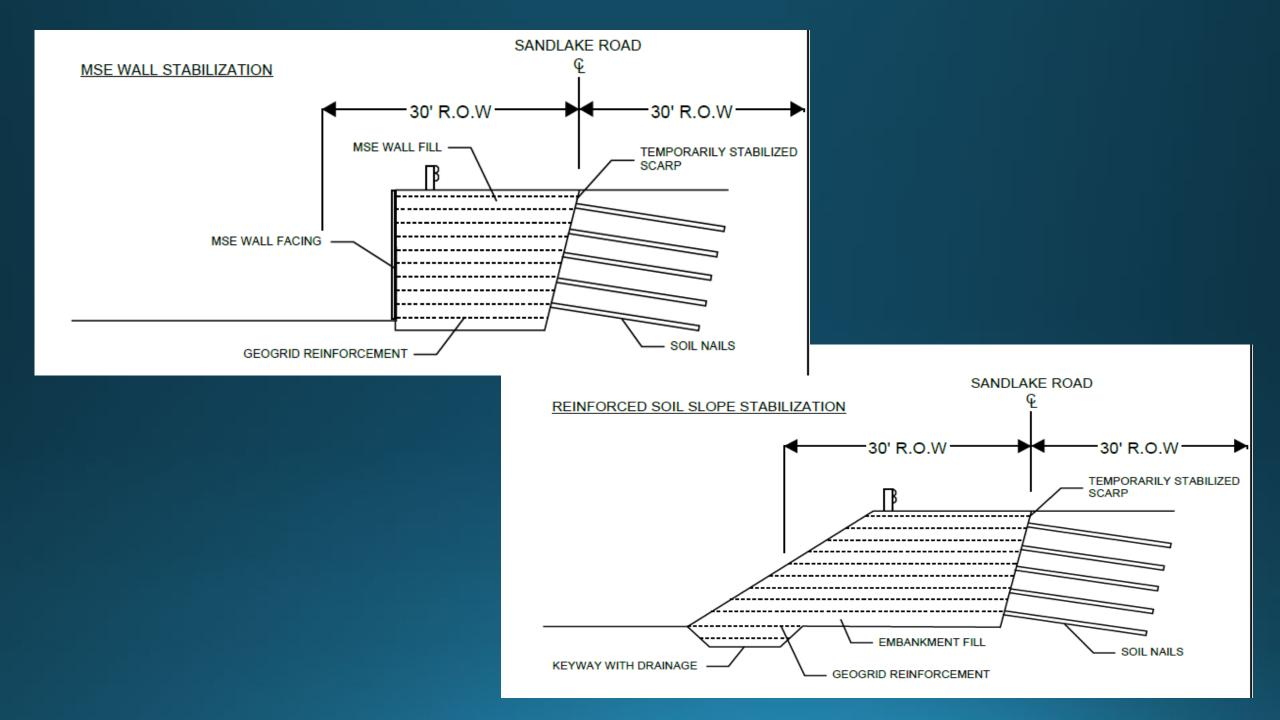
















### FLOODING THROUGHOUT TILLAMOOK COUNTY



#### FLOODING—ALDERBROOK ROAD

### REMOVING LARGE TREE FROM UNDER BEACHY BRIDGE












#### DOWNED TREES THROUGHOUT THE COUNTY

## SLAB CREEK







## HOBSONVILLE POINT



## MEDA LOOP




#### ASSISTING TILLAMOOK PEOPLE'S UTILITY DISTRICT






#### CLEARING FOSS ROAD

# JANUARY 2023 STORM



#### VIEW FROM PUBLIC WORKS TRUCK



#### SNOWY AND ICY CONDITIONS THROUGHOUT THE COUNTY

### CAPE LOOKOUT ROAD (2022)



# CAPE LOOKOUT ROAD (2023)








### **BAYOCEAN ROAD**





# SKYLINE DRIVE



#### ASSISTING SHERRIFF'S DEPT.—CLEARING MT. HEBO



#### HERE'S TO NEW CHALLENGES AND A NEW FISCAL YEAR. PUBLIC WORKS WILL KEEP ON TRUCKIN'.