

**Public Works Road Department** 



#### FY 2015 Road Performance


Road Department Briefing
January 2016



Liane Welch, P.E.
Director
503.842.3419
lwelch@co.tillamook.or.us

#### Your Tillamook County Road Dollars At Work

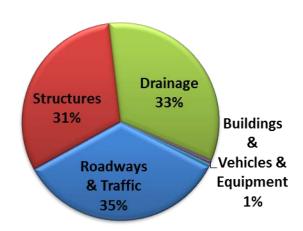
\$845 Million Road System Value in 2015

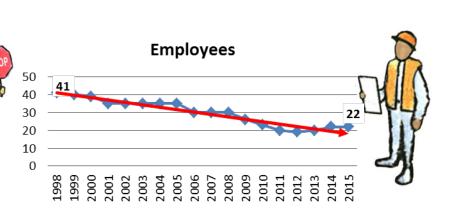




#### What does the Road Department manage?

#### Tillamook County Road Network \$845 Million

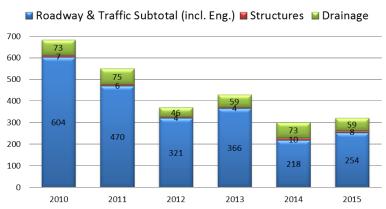




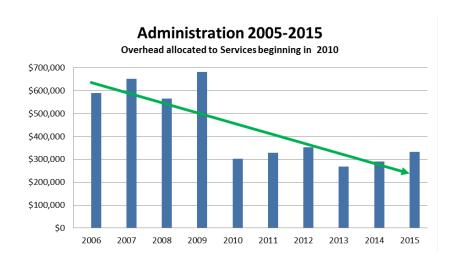
#### **County Road Services Assets** Services 263 paved miles **Vegetation Management** 65 miles gravel roads **Traffic Safety** 101 bridges Materials/Stock Piles Service Request 3,300 culverts management 7 levees **Emergency Response Engineering Services** 5,169 signs (permits & capital projects) 392 miles pavement markings Fleet Management 10 miles guardrails 15 buildings

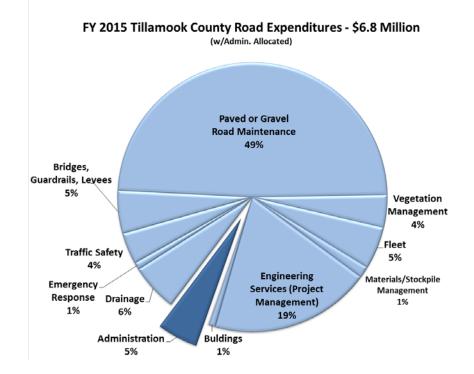
#### Service Requests

2010-2015

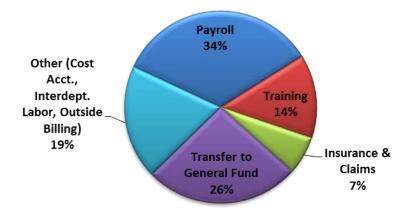


## How do we manage everything?



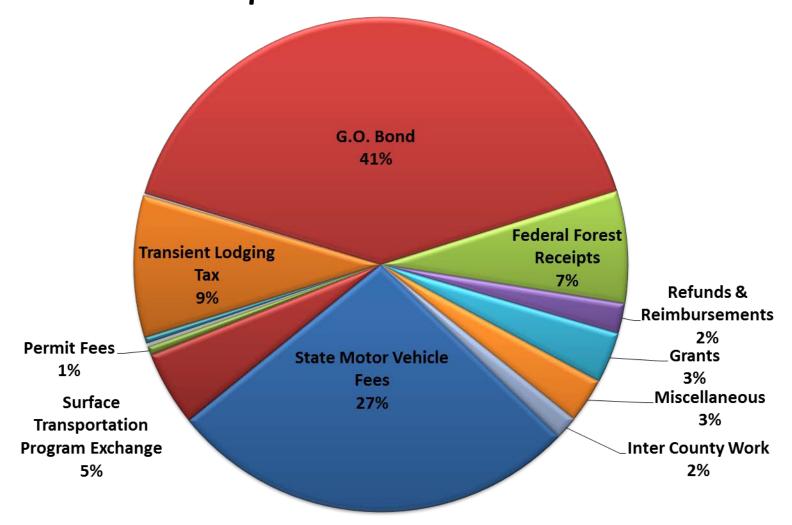


#### 2015 Total Administration \$334,000





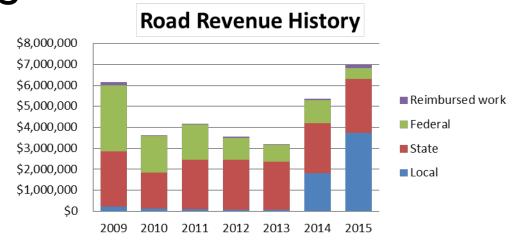
### Road Department Revenues FY 2015 \$7 Million



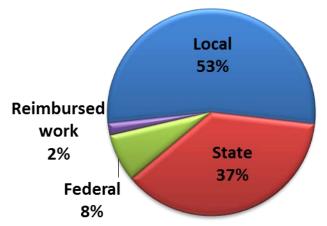


## Local Revenues make up 53% of Road Revenues

- Local revenues (Bond, Transient Lodging Tax, permits ) are 53% of Road Funds in 2015
- Local revenues were approved by voters in fall 2013
- Local revenues are making a difference however aren't enough to meet the estimated \$6.84M average annual funding shortfall



#### Local revenues are 53% of road funds





### \$1.4 M in Funds Administered by ODOT & Partners for County Projects in FY 2015

0	15	1 : 2045					
State and Federal Funde	d Projects on County I						
Cape Meares Loop	Geotechnical Study	\$56,000					
Lommen Bridge	Bridge Design	\$495,000					
Emergency Relief - Resort Drive MP 1.3 (FHWA)	Slope failure design	\$116,000					
Emergency Relief - Resort MP 2.1 (FHWA)	Slope failure design	\$125,000					
Wyss Bridge	Bridge design	\$117,000					
Sand Lake Road 10.5	Culvert	\$35,900					
	replacement						
Whalen Island Bridge	Bridge replacement	\$13,000					
	design						
Other partners' funds for County Projects in FY 15*							
Bear Creek	Culvert	\$112,000					
	replacement with						
	fish passage						
Mapes & Myrtle Creek	Culvert design with	\$68,000					
	fish passage						
George Creek	Culvert replaced	\$234,728					
	with bridge fish						
	passage						
Salmon River Highway	Replace culverts for fish passage						
Total		\$1.4 Million					
**OWEB, Trout Unlimited, Tillamook Estuaries Partnership, Tillamook Bay							
Watershed Council, Nestucca/Neskowin Watershed Council, and USFWS							

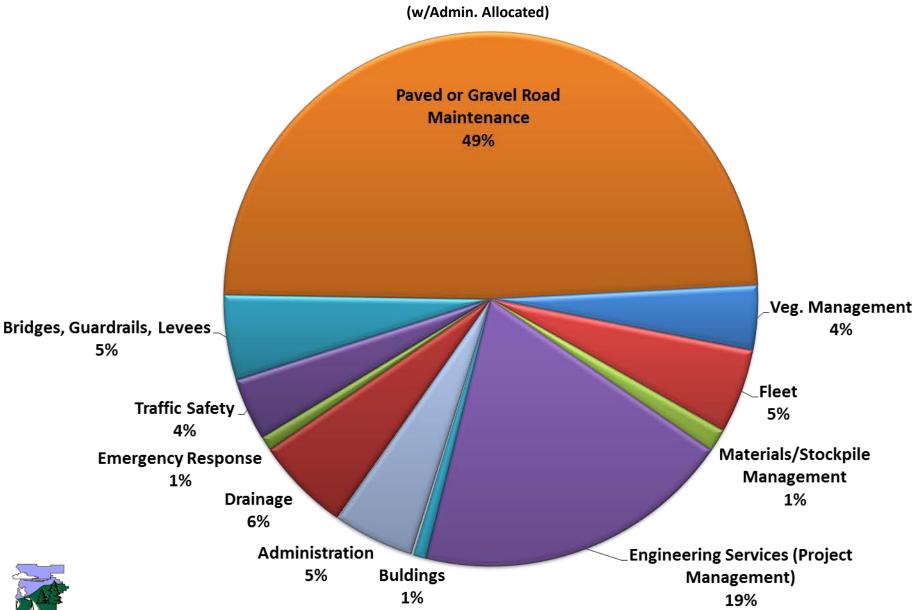


George Creek Culvert - Before



George Creek Bridge Replacement - After

#### **FY 2015 Tillamook County Road Expenditures - \$6.8 Million**





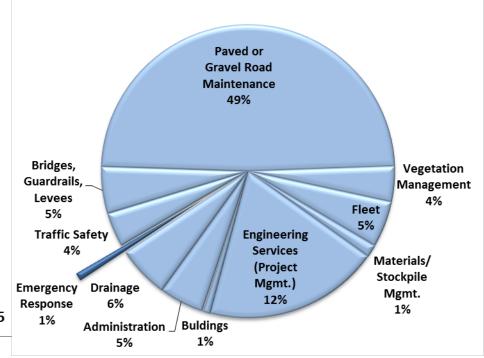
- ✓ Storm response
- ✓ Response to landslides and 911 callouts
- ✓ Emergency preparedness for managing Cascadia Earthquake "Filling the Void of Leadership"
- ✓ Neskowin emergency egress design

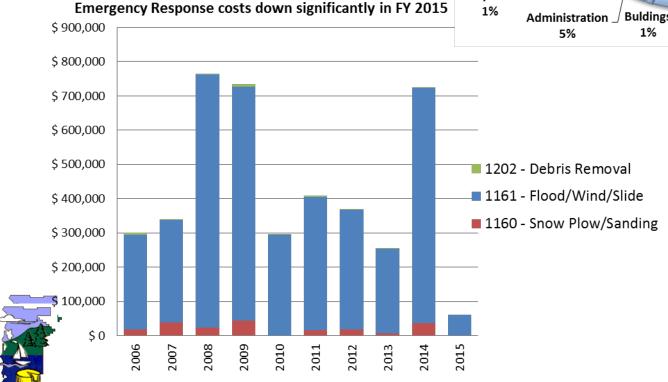
# Public Safety is our highest priority



Alderbrook Road Flooding
Tillamook Headlight Herald, November 2015

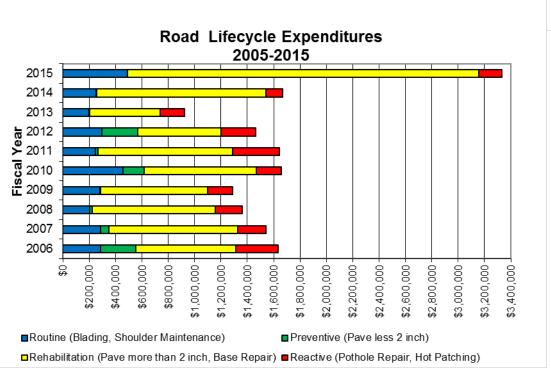
There were fewer weather related emergencies in 2015 however storm response is hard to predict and impacts the budget

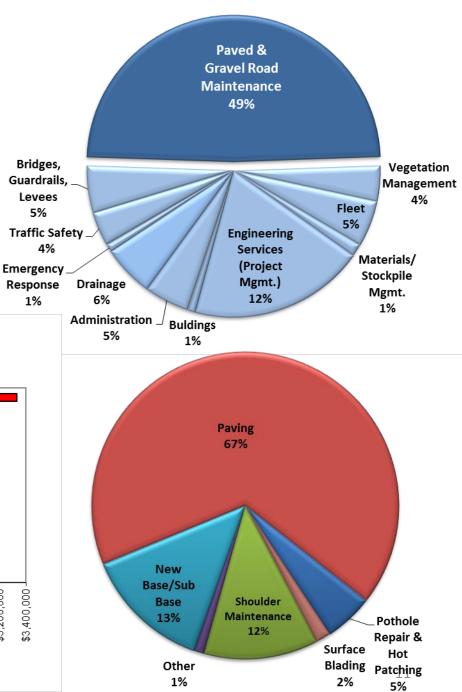






We've focused half of our Road Funds on road rehabilitation and maintenance





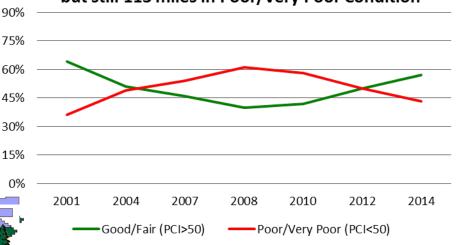
5%

1%

## 2015 focused expenditures on high speed, high volume roads and those that provide economic value to the community

We doubled the roads paved to over 12 miles, including rebuilding 3.9 miles on Latimer and Brooten roads, and paving over 2 miles on Idaville, Necarney City Road, Vaughn and Magnolia.

There are more roads in Good/Fair Condition
but still 113 miles in Poor/Very Poor Condition



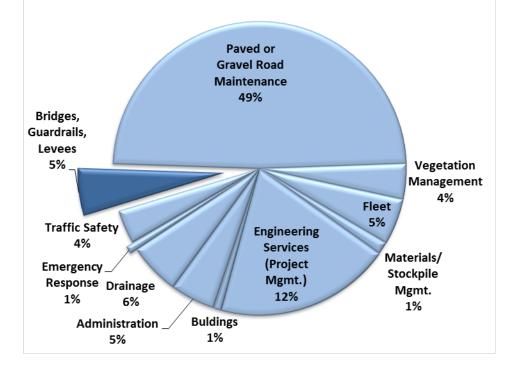
Road miles paved doubled in 2015							
Latimer Road (contract)	Brooten Road (contract)						
Miami River Road	North Fork Road						
Moss Creek	Tohl Road						
Front Street	Sollie Smith						
Fairview	Vaughn						
Idaville	Hobsonville						
Bay Ocean	Wilson River Loop E-W & N-S						
Kilchis River Road	Brickyard						
Hughey Lane	Magnolia						
Elderberry PC Heights	Boquist						
Hodgdon	Parkway Drive						
Savage	Slab Creek S						
Necarney City Road							

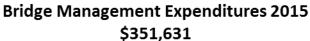


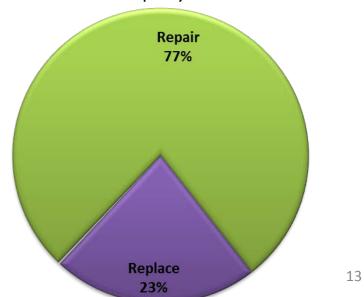


#### Structures

We are implementing a 10year bridge management strategy focused on deferred maintenance, repair and replacement of our bridges.

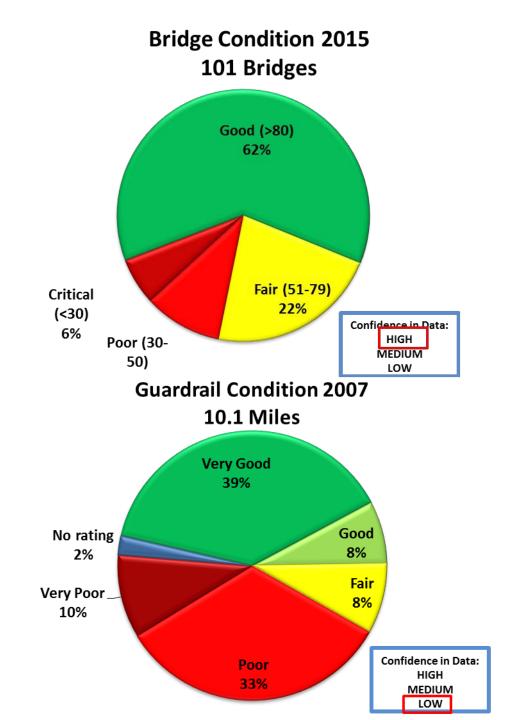








- There are 101 County bridges, 16% are in Poor or Critical Condition
- Almost half of the County's 10 miles of guardrail are in Poor/Very Poor condition.
- Guardrails are replaced after crashes and insurance reimbursement collected and as a part of bridge projects.
- One of 7 levies was inspected in 2015.





#### We're replacing 6 bridges and repaired 6 bridges

#### **Six Bridge Scheduled for Replacement**

Lommen Bridge

Wyss Bridge

Cedar Creek Bridge

S. Fork Trask River Bridge (MP 13)

Holgate Bridge

Whalen Island Bridge

East Beaver Creek\*

#### **Six Bridges Repaired in 2015**

Jim Creek Bridge

Beaver Creek Bridge

Tillamook River (Burton) Bridge

Rice Creek Bridge

Munich Bridge

**Lommen Overpass** 

\*Bridge currently closed due to landslide; plan to remove from inventory and salvage material.



Wyss Bridge - Reconstruction almost completed



Burton Bridge – Deck replaced, structural welding and steel tie rods incorporated

Jim Creek Bridge – Deck replaced, structure excavated, repaired & reinforced



### Even though we've made significant pavement and bridge improvements, we don't have enough money to address all needs



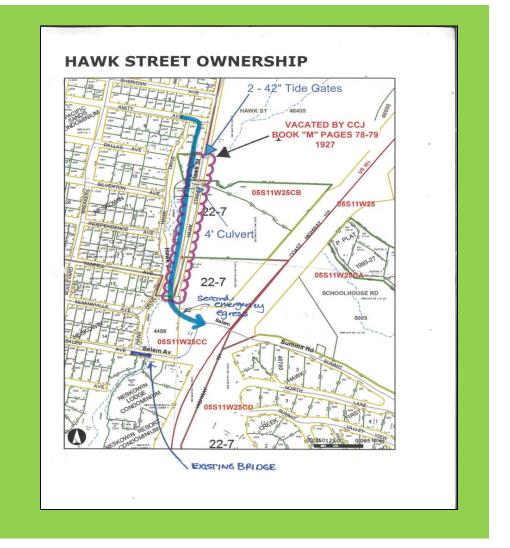
- \$2.5 ER Funds WFLHD designing
- Applied for \$4 million FLAP Grant – Awarded!
- Requires \$400,000 Match
- Applied for \$6.1 million Tiger
   Grant, not awarded to
   County




Cape Meares Loop Road: Landslide

### Neskowin 2nd Ingress/Egress

- Design is underway
  - County, Citizensand State arepartnering to pay
  - Applied for \$670,000 NOAAGrant, not awarded to County

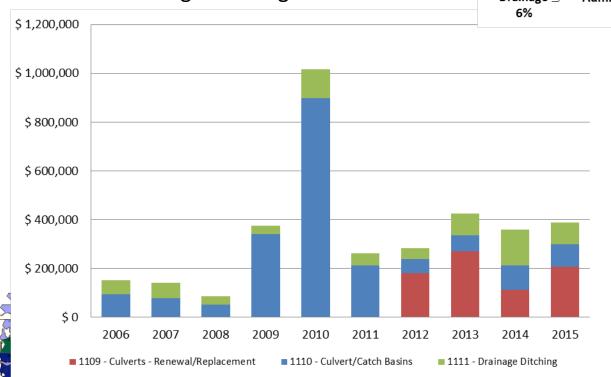


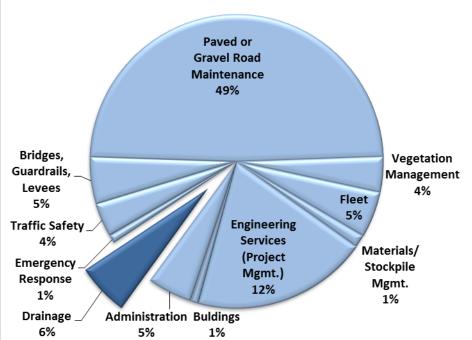




#### Drainage

- Culverts –
   Renewal/Replacement
- Culvert/Cath Basins
- Drainage Ditching





Drainage on county roads is rated an Extreme risk given the wet environment and increasing frequency and severity of weather events.

- Culverts are replaced as paving projects occur (Kilchis River Road)
- We also replace culverts as funding partnerships are found to finance culvert replacements with fish passage significance (Bear Creek Culvert on Brickyard Road and George Creek Bridge on Evergreen Road).



**Culvert Removal** 



**Bear Creek Culvert removed on Brickyard Road** 



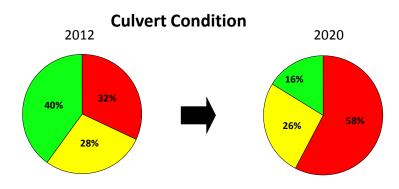
**Bear Creek Culvert on Brickyard Road - After** 

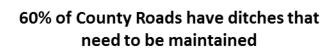


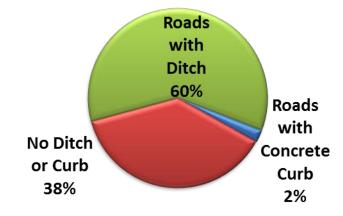
We are not able to keep up with culvert replacement needs. We still lack staff to have an active ditch cleaning program. We continue to repair ditches in a reactive mode.

- We repaired or replaced 595 feet of culverts, less than 1% of the system
- By 2020, we estimate about 2/3 of culverts will be in Poor Condition.
- In FY 2016, another 20% of culverts will be inspected and their condition rated.
- 60% of all County roads have ditches that require some ditching maintenance.



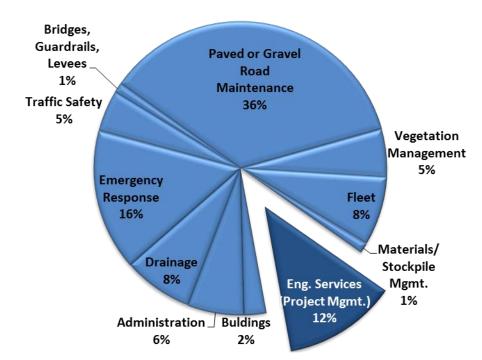


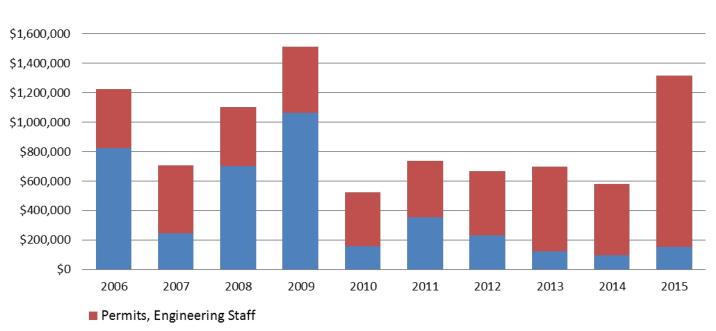






Engineering Services managed capital road & bridge projects and reviewed 148 road permits & 60 community development permits in 2015





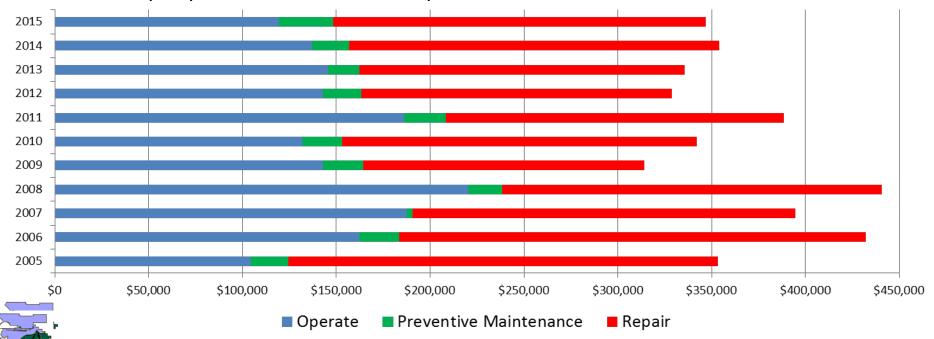
Capital Project, Bridge Design Contracts & Project Management Permits, Engineering Staff



## Vehicles & Equipment

We are falling behind on equipment maintenance because shop staff become part of the summer paving crew. Only 24% of the fleet received Level A maintenance in FY 2015.

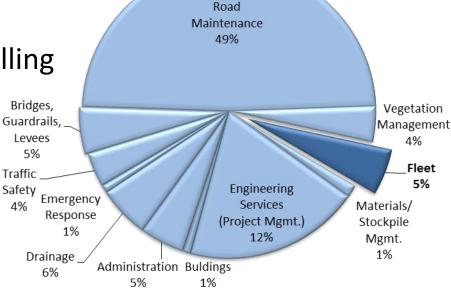
57% of all Shop expenses are for vehicle repair.



We're reducing our fleet costs by selling worn out equipment...

Bridges,

GROVE




Paved or Gravel

Thirteen pieces of worn out equipment to be sold.

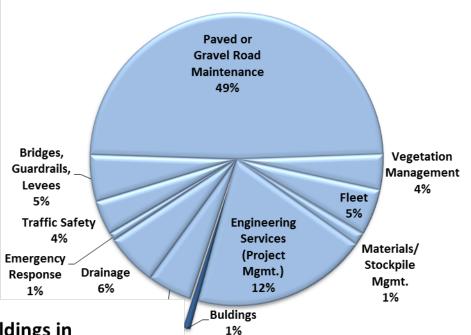
and targeting replacement of critical pieces of equipment...

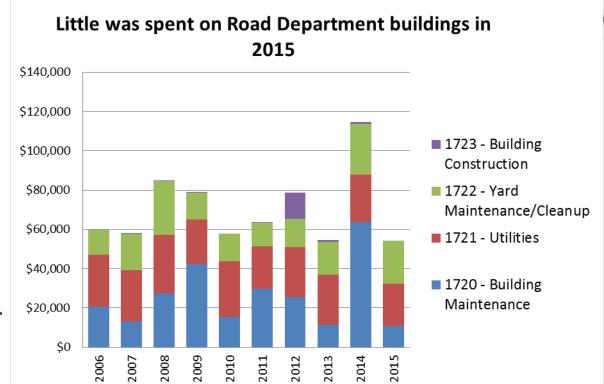
2 pieces of equipment were replaced in 2015 2 tilt trailers 1 used roller





### Buildings







#### Aging buildings require critical repairs

- Improvements to the Sign Shop were made in 2015 and a fence repaired in the Central Yard.
- However, a 2012
   estimate states
   that by 2022 a
   majority of Road
   Department
   buildings will be in
   Poor condition.










#### Traffic Safety – High Risk

- Regulatory signs (stop & warning) control intersections and warn to slow for curves. These are a high priority and inspected every other year at night.
- Regulatory signs are in Good condition.
- Pavement markings are re-painted each year.

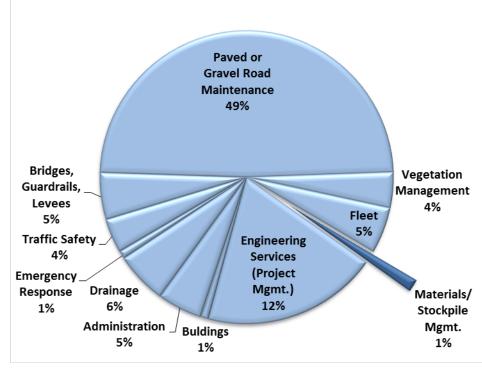


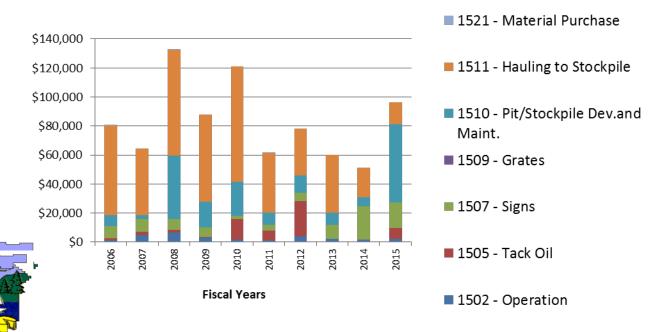
Trask River Road - Signing and Striping





### Materials & Stockpiles





## We crushed rock to support road services in 2015

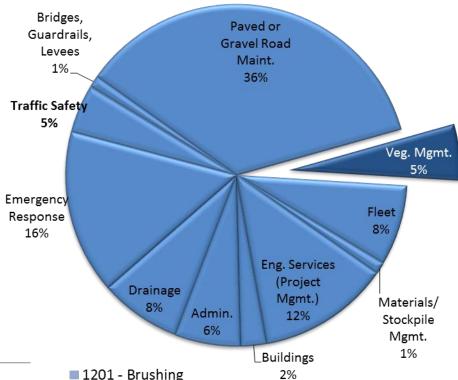


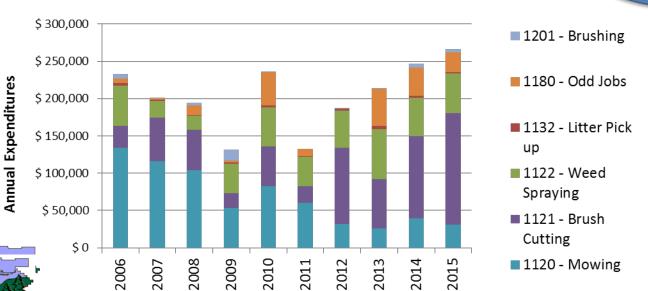


Quarry Development at Clear Creek and Nehalem



### Vegetation Management





## Brush cutting and mowing needs take an increasing amount of the budget and needs aren't met

- Staff reductions
   meant not meeting
   the needs, past
   accomplishments or
   community
   expectations.
- 10% of all complaints are about brush and mowing needs.
- Jail crew do some brushing and mowing when needed. This is paid out of intercounty budget item.





## We are committed to improve the community we live in and work for

- We improved the condition of paved roads, accomplished more & improved the quality of how we did paving work
- We actively participated in the Salmon Super Highway Community Project that is gaining momentum to replace fish barriers in the Nestucca and Tillamook Bay.





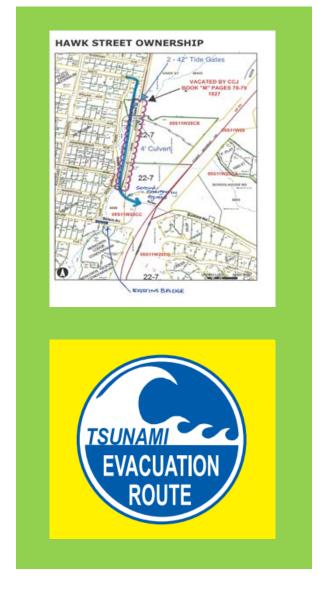


93 projects in 10 years to "reconnect historic habitat, reduce chronic flooding, improve recreation opportunities and stimulate the local economy, both now and for the future."

SUPERHWY

### We are focused on improving safety

- Neskowin 2nd Ingress/Egress
   Design is underway
- We are participating in the Sister County partnership with Umatilla County for response to the Cascadia Earthquake



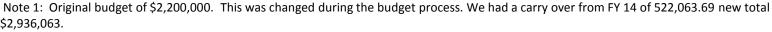


## What is our County Road Management Strategy in 2016?

Ensure roads are safe to travel on throughout the County by slowing long term deterioration.

- ✓ Year 1 (2014) Provide small patches Countywide to hold the system together.
- ✓ Year 2 (2015) Focus expenditures on high speed, high volume roads and those that provide economic value to the community.
- Year 3 (2016) Move into the neighborhoods Countywide for safety and emergency response.

Five Year Revenue Projections 2014-2018											
						Budgeted		Projected	F	Projected	
Revenue		2014		2015		2016		2017		2018	Total
GO Bond	\$	1,717,141	\$	2,827,696	\$	1,866,639	\$	575,112	\$	575,112	\$ 7,561,700
Road Budget	\$	3,039,077	\$	3,501,280	\$	2,966,430	\$ 2	2,470,260	\$ 2	,470,260	\$ 14,447,307
Secure Rural School	\$	582,266									\$ 582,266
Transient Lodging Tax	\$	16,558	\$	645,819	\$	650,000	\$	400,000	\$	400,000	\$ 2,112,377
Tota	<b>I</b> \$	5,355,042	\$	6,974,795	\$	5,483,069	\$ 3	3,445,372	\$ 3	,445,372	\$ 24,703,650



Note 2: Over budget in FY 15 of \$100,000 as of 8/27/14. reduce this amount by \$200,000 +/- for contingency. Original budget \$2,034,117. New budget \$1,861,639.

# December 2015 storm wreaked havoc on our already fragile road system – \$8M in damage assessment



### Questions?



